Pavid Magney Environmental Consulting

DELINEATION OF JURISDICTIONAL WATERS AND RIPARIAN HABITATS FOR LYONS CANYON RANCH, NEWHALL, CALIFORNIA



Prepared for:

UNITED STATES ARMY CORPS OF ENGINEERS and CALIFORNIA DEPARTMENT OF FISH AND GAME

On Behalf of: WESTERN PACIFIC HOUSING

Mission Statement

To provide quality environmental consulting services with integrity that protect and enhance the human and natural environment

March 2004 (Revised June 2004)



Delineation of Jurisdictional Waters and Riparian Habitats for Lyons Canyon Ranch, Newhall, California

Prepared for:

U.S. Army Corps of Engineers

Los Angeles District, Regulatory Branch P.O. Box 532711 Los Angeles, California 90053-2325 Contact: Lisa Mangione 805/585-2143

and

California Department of Fish and Game

Environmental Services Division 4949 Viewridge Avenue San Diego, California 92123 Contact: Betty Courtney 661/263-8306

On Behalf of:

Western Pacific [Housing] Series

21300 Victory Blvd., Ste. 700 Woodland Hills, CA 91367 Contact: Eric Taylor 818/251-5700

Prepared by:

David Magney Environmental Consulting

P.O. Box 1346 Ojai, California 93024-1346 Contact: David L. Magney 805/646-6045

March 2004, Revised 24 June 2004





TABLE OF CONTENTS

PROJECT SCOPE AND PURPOSE	
PROJECT LOCATION	
SECTION II. ENVIRONMENTAL SETTING	
SITE CONDITIONS	
FLORA	
FAUNA	
HABITAT DESCRIPTIONS	
Riverine Habitat	
Palustrine Habitat	
Palustrine Persistent Emergent Habitat	
Palustrine Scrub/Shrub Habitat	
Palustrine Broad-Leaved, Winter-Deciduous Forested Habitat	
Upland Habitat	
California Annual Grassland	
Ruderal Grassland	
Coastal Sage Scrub	
Chaparral	
California Walnut Woodland	
Coast Live Oak Woodland	
MAPPED SOIL UNITS	
Castaic Series	
Yolo Series	
Riverwash	
SECTION III. REGULATORY REQUIREMENTS	
DEFINITIONS	
CORPS JURISDICTION	
Waters of the United States	
Wetlands CDEC CERTAIN CREEK A THONK A CREEK CENTER	
CDFG STREAMBED ALTERATION AGREEMENT	
SECTION IV. METHODOLOGY	•••••
GENERAL APPROACH	
HABITAT CLASSIFICATION	
DELINEATING WATERS OF THE UNITED STATES	
Wetland Delineation	
Wetland Criteria	
Hydrophytic Vegetation	
Hydric Soil	



Table of Contents (continued)

		Page
	Wetland Hydrology	
	ATYPICAL SITUATION	. 28
S	ECTION V. RESULTS	29
Ŋ.	CORPS JURISDICTIONAL WATERS DETERMINATION	
	Corps Jurisdictional Waters of the U.S.	
	Corps Jurisdictional Wetlands	
	CDFG JURISDICTIONAL WETLANDS AND RIPARIAN HABITATS	
	TOTAL JURISDICTIONAL WATERS AND WETLANDS	
\mathbf{S}	ECTION VI. ACKNOWLEDGEMENTS	41
S	ECTION VII. CITATIONS	41
.	PRINTED REFERENCES	
A	PPENDICES	42
	APPENDIX A. LYONS CANYON RANCH ROUTINE WETLAND DETERMINAT	
	FIELD DATA FORMS	
	APPENDIX B. WETLAND DELINEATION MAPS	
	APPENDIX C. CORPS WETLAND DELINEATION MANUAL DATA FORM 3 FO	
	ATYPICAL SITUATIONS	. C
	LIST OF TABLES	
Ta	able	Page
1	Vascular Plants Observed at the Lyons Canyon Ranch Project Site	
	Wildlife Species of the Lyons Canyon Ranch Project Site	
	Lyons Canyon Ranch Surveyed Data Points and Wetland Delineation Determinations	
	Summary of All Jurisdictional Waters, Wetland, and Riparian Areas	
	at Lyons Canyon Ranch	38
	LIST OF FIGURES	
Fi	gure	Page
	General Location Map of Lyons Canyon Ranch Project Site	2
	Aerial Photograph of Lyons Canyon Ranch (26 March 2003)	
	Wetland Delineation Plots Surveyed for the Lyons Canyon Ranch Project Site	
4.	Lyons Canyon Ranch Corps Jurisdictional Waters of the U.S., Including Wetlands	36
5.	Map of the CDFG Jurisdictional Riparian Habitat Area at Lyons Canyon Ranch	37
	Map of All Waters, Wetland, and Riparian Areas at Lyons Canyon Ranch	
B	1-B11. Map(s) of Lyons Canyon Ranch Wetland Delineation	Appendix 1



SECTION I. PROJECT DESCRIPTION

PROJECT SCOPE AND PURPOSE

The Lyons Canyon Ranch project has the potential to negatively affect existing biological resources onsite, and will result in the filling activities of portions of Lyon Canyon Creek and several unnamed tributaries within the project site, which contain jurisdictional waters of the U.S., including wetlands.

The purpose of this wetland delineation is to provide the U.S. Army Corps of Engineers (Corps) with a determination of the presence of waters of the U.S. (including wetlands) on the Lyons Canyon Ranch property, and to satisfy conditions of the California Department of Fish and Game (CDFG) Streambed Alteration Agreement by determining the extent of waters and wetland areas and riparian habitats existing onsite. (Note: the final determination of the Corps' area of jurisdiction lies with the Corps.)

PROJECT LOCATION

Lyons Canyon is an undeveloped 357.9-acre parcel located just west of the Golden State Freeway (I-5) in the general area of the Pico Canyon/Newhall community (Figure 1, General Location Map of Lyons Canyon Ranch Project Site; and Figure 2, Aerial Photograph of Lyons Canyon Ranch [26 March 2003]). The Newhall area of the City of Santa Clarita is located on the east side of I-5. The Stevenson Ranch development in the unincorporated portion of Los Angeles County is immediately to the north while Towsley Canyon is immediately to the south. The Lyons Canyon project site is located (approximately) in most of Sections 4, 5, 6, 7, 8, and 9, of Township 3 North, Range 16 West, Oat Mountain, California Quadrangle (USGS 7.5-minute Series Topographic Map).

The Lyons Canyon Specific Plan area is located in Los Angeles County, immediately adjacent to the current limits of incorporation of the City of Santa Clarita. The site is located west of the I-5 and The Old Road, which serves as a frontage road paralleling the freeway north of Calgrove Boulevard. The Golden State Freeway provides regional access from the site via on- and off-ramps at Calgrove Boulevard.

The Golden State Freeway and The Old Road borders the project site on the east. Further to the east, residential and commercial developments exist within the City of Santa Clarita. Existing residential development within the Stevenson Ranch project is located immediately to the north while vacant land is located to the west. Towsley Canyon Park is located to the immediate south of the specific plan area.

Additional commercial uses, such as restaurants, gas stations, grocery stores, and local shops, are located nearby approximately two miles north of the site at the Lyons Canyon Road/I-5 interchange. Six Flags Magic Mountain amusement park is located approximately five miles north on I-5.

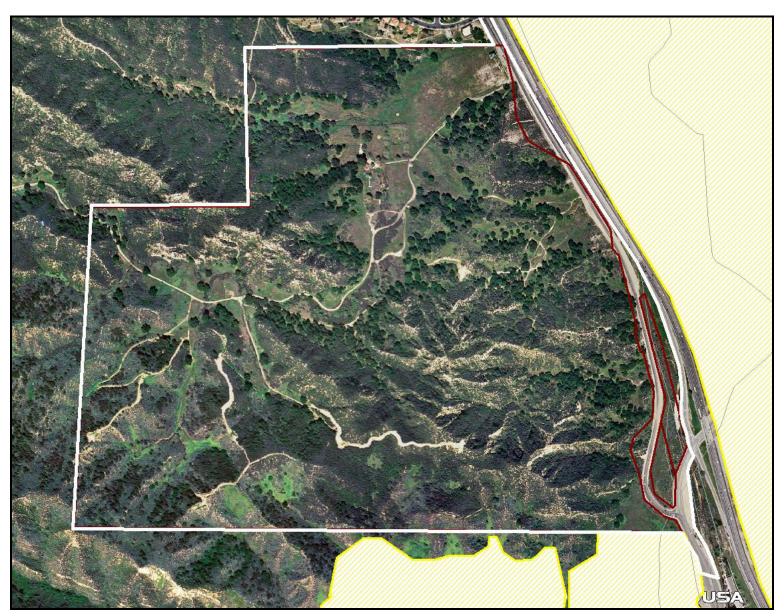


Project Site

Figure 1. General Location Map of Lyons Canyon Ranch Project Site



Figure 2. Aerial Photograph of Lyons Canyon Ranch (26 March 2003)





SECTION II. ENVIRONMENTAL SETTING

This section provides the Lyons Canyon Ranch floristic resources, including the project site flora and a description of the habitat types observed onsite. This section also includes the project site fauna and describes the soil units mapped onsite.

SITE CONDITIONS

The general condition of the Lyons Canyon Ranch project site is influenced by several factors. Although the approximate 400-acre project site is predominantly open space and is undeveloped, the project site has been influenced greatly by humans for many years. Historically, the Lyons Canyon property was used as an outdoor set for filmmaking. Although undeveloped, the site is bisected by numerous dirt roads, which were created for various television and film productions. The project site is scattered with film props and portions of the property (lower elevations) have been graded for filming purposes as well. DMEC has no information as to whether any of those activities within jurisdictional waters were conducted under the benefit of required permits from the Corps or CDFG.

The Lyons Canyon project site is also completely burned as a result of the October 2003 Simi Wildfire, which has significantly altered the vegetation onsite. The fire burned all vegetation onsite and killed several wildlife species.

Elevations of the project site range from approximately 1,350 feet to approximately 2,200 feet, and the topography consists of gradual to very steep slopes. The flora and fauna onsite are relatively high in species richness and diversity, especially considering the human and natural disturbances influencing the project site. The predominant vegetation types onsite include Riparian Scrub, Riparian Woodland, California Annual Grassland, Coastal Sage Scrub, Chaparral, California Walnut Woodland, and Coast Live Oak Woodland.



Lyon Canyon Creek, 23 February 2004, view north of burned Coast Live Oak trees and chaparral.





Lyons Canyon Ranch, 10 December 2003, view south of small drainage from southwest center area.



Lyon Canyon Creek, 17 December 2003 (left) and 23 February 2004 (right), view (upstream) southwestward at Transect H.

FLORA

Various combinations of plants form unique plant communities and wildlife habitats contributing to the landscape of an area. As a result of the October 2003 wildfire, the Lyons Canyon Ranch project site currently apparently has a relatively low species richness (observable), compared to the species richness present prior to the fire. However, plant species richness is expected to be higher the first few years following the wildfire because numerous fire-following annual and short-lived perennials will sprout after long dormancies. All vascular plant species, observed and identified during the wetland delineation field surveys, are listed in Table 1, Vascular Plants Observed at the Lyons Canyon Ranch Project Site. Table 1, which is alphabetized by scientific (botanical) name (according to Hickman 1993), includes the common name, growth habit, wetland indicator status (according to Reed 1988), and botanical family name for each vascular plant species observed onsite.



The Lyons Canyon Ranch project site contains at least 115 vascular plants, 90 (78%) of which are native species, while the remaining 25 species (22%) are introduced (nonnative) taxa. The ratio of native to nonnative taxa for the project site (76% to 24%) is close to the ratio for the entire California flora (Hickman 1993) and other smaller regions within California.

Twenty-five (25) of these 115 taxa are considered hydrophytes, and are assigned a status of least FAC (or facultative species [Reed 1988]). Several additional plant species likely occurred onsite prior to the wildfire, and many species may become identifiable as the vegetation succeeds back to normal conditions.



Marah macrocarpus (California Man-root), near Transect BW. (23 February 2004)



Juncus balticus (Baltic Rush) emerging at margins of Lyon Canyon Creek near Transect E. (23 February 2004)



Table 1. Vascular Plants Observed at the Lyons Canyon Ranch Project Site

Scientific Name ¹	Common Name	Habit ²	WIS ³	Family
Adenostoma fasciculatum	Chamise	S		Rosaceae
Ambrosia acanthicarpa	Burweed	AH		Asteraceae
Amsinckia menziesii var. ?	Common Fiddleneck	AH	•	Boraginaceae
Anagallis arvensis*	Scarlet Pimpernel	AH	FAC	Primulaceae
Arctostaphylos glauca	Bigberry Manzanita		•	Ericaceae
Artemisia californica	California Sagebrush	S	•	Asteraceae
Artemisia douglasiana	Mugwort	PH	FACW	Asteraceae
Artemisia tridentata spp. tridentata	Great Basin Sagebrush	S	•	Asteraceae
Avena barbata *	Slender Wild Oat	AG	*	Poaceae
Baccharis pilularis	Coyote Brush	S		Asteraceae
Baccharis salicifolia	Mulefat	S	FACW	Asteraceae
Brassica nigra*	Black Mustard	AH		Brassicaceae
Brickellia californica	California Brickellbush	S	FACU	Asteraceae
Bromus diandrus *	Ripgut Grass	AG	(FACU)	Poaceae
Bromus hordeaceus*	Soft Chess	AG	FACU-	Poaceae
Bromus madritensis ssp. rubens *	Red Brome	AG	NI	Poaceae
Calystegia macrostegia ssp. ?	Morning-glory	PV	•	Convolvulaceae
Camissonia cf. californica	Mustard Primrose	AH	•	Onagraceae
Ceanothus crassifolius var. crassifolius	Snowball Ceanothus	S		Rhamnaceae
Centaurea melitensis *	Tocalote	AH	•	Asteraceae
Chenopodium album *	Lambsquarters	AH	FAC	Chenopodiaceae
Chlorogalum pomeridianum var. pomeridianum	Common Soap Plant	PH		Liliaceae
Circium occidentale var. ?	Cobweb Thistle	AH	*	Asteraceae
Clarkia sp. 1	Clarkia	AH	•	Onagraceae
Clarkia sp. 2	Clarkia	AH	•	Onagraceae
Claytonia parviflora	Small-flowered Miner's Lettuce	AH	FAC	Portulaceae
Claytonia perfoliata ssp. mexicana	Mexican Miner's Lettuce	AH	FAC	Portulaceae
Conyza canadensis	Horseweed	АН	FAC	Asteraceae
Croton californicus var. californicus	California Croton	PH		Euphorbiaceae
Cryptantha sp.	Forget-me-not	AH		Boraginaceae
Datura wrightii	Jimson Weed	AH		Solanaceae

¹ * = Introduced/nonnative plant species. Scientific names follow Hickman (1993), Flora of North America Committee (2001-2004), and Boyd (1999).

² Habit definitions: AG = annual grass; AH = annual herb; PF = perennial fern; PG = perennial grass; PH = perennial herb; PV = perennial vine; S= shrub; T = tree.

³ WIS = Wetland Indicator Status. The following code definitions are according to Reed (1988):

OBL = obligate wetland species, occurs almost always in wetlands (>99% probability).

FACW = facultative wetland species, usually found in wetlands (67-99% probability).

FAC = facultative species, equally likely to occur in wetlands or nonwetlands (34-66% probability).

FACU = facultative upland species, usually found in nonwetlands (67-99% probability).

⁺ or - symbols are modifiers that indicate greater or lesser affinity for wetland habitats.

NI = no indicator has been assigned due to a lack of information to determine indicator status.

^{* =} a tentative assignment to that indicator status by Reed (1988).

Parentheses around a status indicates a wetland status as suggested by David L. Magney based on extensive field observations.



Scientific Name ¹	Common Name	Habit ²	WIS ³	Family
Dichelostemma capitatum ssp. capitatum	Blue Dicks	PH		Liliaceae
Distichlis spicata	Salt Grass	PG	FACW	Poaceae
Emmenanthe penduliflora	Whispering Bells	AH		Hydrophyllaceae
Eremocarpus setigerus	Dove Weed	AH		Euphorbiaceae
Ericameria ericoides ssp. ericoides	Mock Heather	S		Asteraceae
Eriodictyon crassifolium	Yerba Santa	S		Boraginaceae
Eriogonum sp.	Annual buckwheat	AH		Polygonaceae
Eriogonum fasciculatum var. polifolium	Hoary California Buckwheat	S		Polygonaceae
Eriophyllum confertiflorum	Golden Yarrow	PH		Asteraceae
Erodium cicutarium *	Redstem Filaree	AH		Geraniaceae
Eucrypta chrysanthemifolia var. chrysanthemifolia	Common Eucrypta	AH		Boraginaceae
Gnaphalium luteo-album*	Cudweed Everlasting	AH	FACW-	Asteraceae
Hazardia squarrosa	Sawtooth Goldenbush	S		Asteraceae
Heliotropium curassavicum	Alkali Heliotrope	PH	OBL	Boraginaceae
Heteromeles arbutifolia	Toyon	S		Rosaceae
Heterotheca grandiflora	Telegraph Weed	ВН		Asteraceae
Hirschfeldia incana *	Summer Mustard	ВН		Brassicaceae
Juglans californica var. californica	Southern California Black Walnut	T	FAC	Juglandaceae
Juncus of balticus	Baltic Rush	PH	OBL	Juncaceae
Lactuca serriola*	Prickly Wild Lettuce	AH	FAC	Asteraceae
Lamium amplexicaule*	Henbit	AH		Lamiaceae
Lathyrus vestitus ssp. ?	Pacific Peavine	PV		Fabaceae
Leptodactylon californicum ssp. glandulosum	Glandular Prickly Phlox	S		Polemoniaceae
Lessingia filaginifolia	Cudweed-aster	РН		Asteraceae
Leymus condensatus	Giant Wildrye	PG	FACU	Poaceae
Lotus salsuginosus	Coastal Lotus	АН		Fabaceae
Lupinus bicolor	Bicolored Lupine	АН	-	Fabaceae
Lupinus hirsutissimus	Stinging Lupine	AH		Fabaceae
Lupinus sparsiflorus ssp. sparsiflorus	Few-flowered Lupine	AH		Fabaceae
Lupinus succulentus	Fleshy Lupine	AH		Fabaceae
Lupinus truncatus	Truncate-leaved Lupine	AH		Fabaceae
Malacothamnus sp.	Bush mallow	S		Malvaceae
Malacothrix saxatilis var. ?	Cliff-aster	РН		Asteraceae
Malosma laurina	Laurelleaf Sumac	S		Anacardiaceae
Malva parviflora *	Cheeseweed	АН		Malvaceae
Marah macrocarpus var. macrocarpus	Large-fruited Man-root	PV		Cucurbitaceae
Marrubium vulgare *	White Horehound	PH/S	FAC	Lamiaceae
Medicago polymorpha*	Bur-clover	AH	(FACU)	Fabaceae
Melilotus indica *	Sourclover	AH	FAC	Fabaceae
Mimulus longiflorus	Bush Monkeyflower	S		Scrophulariaceae
Mirabilis californica	California Wishbone Bush	PH		Nyctaginaceae
Nemophila sp.	Nemophila	AH		Boraginaceae
Nicotiana glauca *	Tree Tobacco	S	FAC	Solanaceae
Paeonia californica	California Peony	PH		Paeoniaceae
Pellaea mucronata var. mucronata	Birdsfoot Fern	PF	_	Pteridaceae



Scientific Name ¹	Common Name	Habit ²	WIS ³	Family
Pentagramma triangularis	Goldenback Fern	PH		Pteridaceae
Phacelia cf. brachyloba	Lobed Phacelia	AH	-	Boraginaceae
Phacelia cf. imbricata	Imbricate Phacelia	AH	-	Boraginaceae
Phacelia sp.	Phacelia	AH		Boraginaceae
Phoradendron villosum	Oak Mistletoe	PH		Viscaceae
Picris echioides*	Bristly Ox-tongue	AH	FAC*	Asteraceae
Polygonum sp.	knotweed	PH	FAC	Polygonaceae
Populus fremontii ssp. fremontii	Fremont Cottonwood	Т	FACW	Salicaceae
Prunus ilicifolia	Hollyleaf Cherry	S		Rosaceae
Pterostegia drymarioides	Fairy Mist	PF		Pteridaceae
Quercus agrifolia var. agrifolia	Coast Live Oak	T	(FACU)	Fagaceae
Quercus berberidifolia	Scrub Oak	S		Fagaceae
Quercus douglasii	Blue Oak	Т		Fagaceae
Quercus lobata	Valley Oak	T	FAC*	Fagaceae
Rhamnus ilicifolia	Hollyleaf Redberry	S		Rhamnaceae
Rhus ovata	Sugar Bush	S		Anacardiaceae
Rhus trilobata var. ?	Skunkbrush	S	NI	Anacardiaceae
Ribes cf. malvaceum	Chaparral Current	S		Grossulariaceae
Rumex crispus*	Curly Dock	PH	FACW-	Polygonaceae
Rumex hymenosepalus	Wild Rhubarb	PH		Polygonaceae
Salix lasiolepis var. lasiolepis	Arroyo Willow	S/T	FACW	Salicaceae
Salix laevigata	Red Willow	Т	FACW	Salicaceae
Salsola tragus *	Russian Thistle	AH	FACU+	Chenopodiaceae
Salvia leucophylla	Purple Sage	S	-	Lamiaceae
Salvia mellifera	Black Sage	S	•	Lamiaceae
Sambucus mexicana	Blue Elderberry	S	FAC	Caprifoliaceae
Sanicula crassicaulis	Pacific Sanicle	PH	•	Apiaceae
Schismus cf. arabicus*	Arabian Grass	AG	-	Poaceae
Selaginella bigelovii	Bigelow Spike-moss	PF		Selaginellaceae
Silybum marianum*	Milk Thistle	AH		Asteraceae
Sisyrinchium bellum	Blue-eyed Grass	PH	-	Iridaceae
Sisymbrium sp.	Mustard	AH	•	Brassicaceae
Solanum xantii var. xantii	Chaparral Nightshade	S	-	Solanaceae
Sonchus asper*	Prickly sow-thistle	AH	FAC	Asteraceae
Stellaria cf. media*	Common Chickweed	AH	FACU	Caryophyllaceae
Stephanomeria sp.	Wire-lettuce	AH	-	Asteraceae
Tauschia arguta	Tauschia	PH	-	Apiaceae
Verbena lasiostachys	Western Verbena	PH	FAC-	Verbenaceae
Yucca whipplei	Our Lord's Candle	S		Agavaceae





Lotus salsuginosus (Coastal Lotus), 23 February 2004, near Transect BW



Adenostoma fasciculatum (Chamise) stump sprouts, 23 February 2004, near Transect BW.

FAUNA

DMEC's site visits allowed only a cursory survey of and the project site's wildlife diversity. The Lyons Canyon Ranch project site wildlife survey found evidence of many wildlife species, especially mammals. The wildfire forced many animals into the drainages and waterways throughout the project site, where they became trapped and were killed by the fire. The project area appears to have consisted of a relatively species-rich fauna prior to the wildfire. The bird species observed onsite were especially abundant onsite and were observed in large flocks. At least 34 wildlife species were observed onsite as contributing to the Lyons Canyon Ranch fauna. Table 2, Wildlife Species of the Lyons Canyon Ranch Project Site, lists the



wildlife species directly observed (by sight) and detected (by sign). Table 2 includes the scientific and common names of the project site herptofauna (amphibians and reptiles), avifauna (birds), mammals, and invertebrates (insects and spiders). Additional wildlife may use the site at least seasonally, and species richness is likely to be higher than documented here, especially for invertebrates.

Table 2. Wildlife Species of the Lyons Canyon Ranch Project Site

Scientific Name ⁴	Common Name						
Herptofauna							
Bufo boreas halophilus	California Western Toad						
Sceloporus occidentalis	Western Fence Lizard						
Pituophis melanoleucus	Gopher Snake						
Avifauna							
Cathartes aura	Turkey Vulture						
Accipiter cooperii	Cooper's Hawk						
Buteo jamaciaensis	Red-tailed Hawk						
Columba fasciata	Band-tailed Pigeon						
Callipepla californica	California Quail						
Zenaida macroura	Mourning Dove						
Calypte anna	Anna's Hummingbird						
Colaptes auratus	Northern Flicker						
Melanerpes formicivorus	Acorn Woodpecker						
Aphelocoma coerulescens	Western Scrub Jay						
Corvus brachyrhynchos	American Crow						
Corvus corvax	Common Raven						
Baeolophus ridgwayi	Oak Titmouse						
Sialia mexicana	Western Bluebird						
Turdus migratorius	American Robin						
Mimus polyglottos	Northern Mockingbird						
Pipilo crissalis	California Towhee						
Zonotrichia leucophrys	White-crowned Sparrow						
Euphagus cyanocephalus	Brewer's Blackbird						
Sturnus vulgaris *	European Starling						
Carpodacus mexicanus	House Finch						
•	Mammals						
Spermophilus beecheyi	California Ground Squirrel						
Thomomys bottae	Botta's Pocket Gopher						
Peromyscus cf. californicus	California Mouse						
Urocyon/Vulpes sp.	Fox (skeleton)						
Canis latrans	Coyote (scat, skeleton)						
Lynx rufus	Bobcat (skull)						
Odocoileus hemionus	Mule Deer (tracks, skeleton)						
	Invertebrates						
Agelenopsis sp.	Funnel Web Spider						
Culicidae	Mosquito						
Apis mellifera *	European Honey Bee						

⁴ * = nonnative species. Note: this list of wildlife species is not intended to be considered complete by any definition; rather, it represent a listing of those wildlife species observed incidentally during the performance of the delineation of jurisdictional wetlands.



HABITAT DESCRIPTIONS

Three general habitat types currently exist in the immediate vicinity of the Lyons Canyon Ranch project site, including Riverine, Palustrine, and Upland habitats. These habitat types include several plant communities that make up the landscape of Lyons Canyon Ranch. Descriptions are provided in the following subsections for the following habitats and plant communities:

- **Riverine Habitat** (more or less unvegetated);
- Palustrine Habitat (Saltgrass Meadow, Mulefat Scrub, Mexican Elderberry Scrub, Arroyo Willow Woodland, and Red Willow Woodland); and
- Upland Habitat (California Annual Grassland, Ruderal Grassland, Coastal Sage Scrub, Chaparral, California Walnut Woodland, and Coast Live Oak Woodland).

The Palustrine and Riverine habitats include the plant communities associated with jurisdictional waters of the U.S. These habitat types were determined within the project site based on field surveys and observations, the wetland delineation results, and aerial photographs.

Riverine Habitat

A Riverine system includes all wetlands and deepwater habitats contained within a channel, with two exceptions: (1) wetlands dominated by trees, shrubs, persistent emergents, emergent mosses, or lichens; and (2) habitats with water containing ocean-derived salts in excess of 0.5‰. Channel is defined as a conduit that periodically or continuously contains moving water, or that forms a connecting link between two bodies of water. The streambed habitat, observed within the Riverine system throughout the vicinity of the project site, is further classified as Riverine Intermittent Sand Streambed. The Intermittent subsystem of the Riverine system exists where the channel contains nontidal flowing water for only part of the year. When active flows are not present, surface water may be absent or water may remain in isolated pools. (Cowardin et al. 1979.)

The Riverine Intermittent Sand Streambed habitat occurs infrequently along small reaches of Lyon Canyon Creek and its tributaries. The Riverine habitat onsite is largely unvegetated and contains recent fluvially deposited sediments otherwise known as Riverwash materials (described below in Mapped Soil Units).

Palustrine Habitat

The Palustrine system includes all nontidal wetlands dominated by trees, shrubs, persistent emergents, emergent mosses or lichens, and all such wetlands that occur in tidal areas where salinity due to ocean-derived slats is below 0.5% (Cowardin et al. 1979). The Palustrine habitats observed at the Lyons Canyon Ranch site are further classified and defined below.

Palustrine habitats in Lyon Canyon Creek can be characterized as performing various hydrologic, geomorphologic, biogeochemistry, and plant and wildlife habitat functions. The performance of these functions is largely dependent upon the maintenance of natural channel morphology and native plant communities.

The Palustrine Shrub-Scrub and Forested habitats onsite are used as nesting and foraging habitat for several species of birds, and as cover and foraging habitat for small and large mammals, some of which may use the site as a movement corridor. Palustrine habitat function is increased by the presence of adjacent natural upland habitats, which together create high species richness and structural diversity onsite.



Palustrine Persistent Emergent Habitat

Palustrine Persistent Emergent habitat is characterized by erect, rooted, herbaceous hydrophytes, excluding mosses and lichens. This habitat usually consists of persistent plant species that normally remain standing at least until the beginning of the next growing season (Cowardin et al. 1979). The Palustrine Emergent habitat observed onsite is described below as Saltgrass Wet Meadow.

SALTGRASS WET MEADOW

Saltgrass Wet Meadow is plant community dominated by the hydrophytic perennial grass *Distichlis spicata*. The National Inventory of Wetland Plants (Reed 1988) lists *Distichlis spicata* with a wetland indicator status of FACW (a facultative wetland species), meaning that 67 to 99 percent of observed occurrences are in wetlands (Reed 1988). This species occurs predominantly in saltmarshes and in moist alkaline or saline areas at elevations below 1,000 meters (Hickman 1993). Typically, Saltgrass Wet Meadow includes groundlayer contributions of annual grasses and herb species. This plant community forms a low, dense, often matted ground layer on permanently moist soils, and tolerates haline to saline water chemistry. This plant community occupies the landscape transitional between upland grassland habitats to wetter conditions and has the potential for higher species richness compared to other adjacent plant communities. Sawyer and Keeler-Wolf (1995) describe this plant community as Saltgrass Series.

Due to the vegetation clearing caused by the Simi Wildfire (October 2003), only a few sparse associate species (most were seedlings unidentifiable to the species level) were observed onsite contributing to the herbaceous layer of Saltgrass Wet Meadow, and they include *Verbena lasiostachys* (Western Verbena), *Medicago polymorpha* (Common Burclover), *Polygonum* sp. (knotweed), *Claytonia parviflora* (Smallflowered Miner's Lettuce), *Silybum marianum* (Milk Thistle), and several species of unidentifiable annual grasses (most likely *Avena barbata, Bromus diandrus*, and *B. madritensis* ssp. *rubens*). An example of Saltgrass Wet Meadow is located in the vicinity of Plot BB1.

Palustrine Scrub/Shrub Habitat

Palustrine Scrub/Shrub habitat is dominated by woody plants less than six meters tall. Contributing plants include true shrubs that are typically small or stunted due to environmental conditions. Palustrine Scrub-Shrub habitats may represent a successional stage leading to Palustrine Forested habitats, or may be relatively stable communities. (Cowardin et al. 1979.) The two Palustrine Scrub-Shrub habitats observed onsite are described below as Mulefat Scrub and Mexican Elderberry Scrub.

MULEFAT SCRUB

Mulefat Scrub is dominated by *Baccharis salicifolia*, which is a native shrub or small tree that is found at elevations below 1,250 meters (Hickman 1993). The National Inventory of Wetland Plants (Reed 1988) lists Mulefat with a wetland indicator status of FACW.

Mulefat Scrub, or Mulefat Series (Sawyer and Keeler-Wolf 1995), forms a continuous scrub canopy of less than four meters tall growing over a sparse ground layer. This plant community requires seasonally flooded or saturated, freshwater, wetland habitats, such as canyon bottoms, irrigation ditches, and moist streamsides or channels. Mulefat often occurs in pure stands or may mix, at a fine scale, with other wetland series. Mulefat often forms ecotonal transitions between riparian and upland scrub communities.

Mulefat was often the only species remaining and/or identifiable at several plots; however, the scattered (re)sprouting or remaining, associate, native and nonnative plant species observed growing with Mulefat Scrub include: annual grasses (Avena sp. and Bromus spp.), Amsinckia menziesii (Common Fiddleneck), Anagallis arvensis (Scarlet Pimpernel), Artemisia douglasiana (Mugwort), Erodium cicutarium (Redstem Filaree), Eucrypta chrysanthemifolia var. chrysanthemifolia (Common Eucrypta), Heliotropium curassavicum (Alkali Heliotrope), Hirschfeldia incana (Summer Mustard), Leymus condensatus (Giant



Wildrye), Marah macrocarpus var. macrocarpus (Big-fruited Man-root), Medicago polymorpha, Sambucus mexicana (Mexican Elderberry), and Silybum marianum. An example of Mulefat Scrub is located in the vicinity of Plot H1.

MEXICAN ELDERBERRY SCRUB

Mexican Elderberry Scrub is dominated by *Sambucus mexicana*, which is a common large shrub that produces cream-colored flowers and bluish-black berries. This species is commonly found growing along streams at elevations below 3,000 meters (Hickman 1993). Mexican Elderberry is listed with a wetland indicator status of FAC, or a facultative species that is equally likely to occur in wetlands as in non-wetlands (Reed 1988).

Mexican Elderberry Scrub, or Mexican Elderberry Series (Sawyer and Keeler-Wolf 1995) typically forms an intermittent shrub canopy, of less than eight meters tall, over various riparian scrub shrubs and a grassy ground layer. This series occurs in intermittently flooded or seasonally saturated soils of freshwater wetlands, such as stream banks, floodplains, and open riparian forests at elevations below 300 meters. *S. mexicana* is also common in many series, often as a small emergent tree over Coastal Sage Scrub, chaparral communities, and as an understory to woodlands. Mulefat was often the only species remaining and/or identifiable at several plots; however, the scattered (re)sprouting or remaining, associate, native and nonnative plant species observed growing with Mexican Elderberry Scrub include most of those listed above for Mulefat Scrub. However, *Distichlis spicata*, *Salix* spp. (Arroyo Willow and Red Willow), and *Baccharis salicifolia* were also observed frequently growing with stands of Mexican Elderberry. An example of Mexican Elderberry Scrub is located in the vicinity of Plot E1.

Palustrine Broad-Leaved, Winter-Deciduous Forested Habitat

Palustrine Broad-leaved, Winter-deciduous Forested habitat is characterized by woody, broad-leaved (as apposed to needle-leaved), winter-deciduous (looses leaves in the winter season) vegetation that is six meters tall or taller. This habitat possesses an overstory of trees, an understory of young trees and shrubs, and an herbaceous layer. (Cowardin et al. 1979.) The Palustrine Forested habitat observed onsite is described below as Arroyo Willow Woodland and Red Willow Woodland.

ARROYO WILLOW WOODLAND

Arroyo Willow Woodland, or Arroyo Willow Series (Sawyer and Keeler-Wolf 1995), is dominated by *Salix lasiolepis* (Arroyo Willow), with *Baccharis salicifolia* as an important contributor. Arroyo Willow is a winter-deciduous shrub or small tree with shinny dark green (upper surface) and grayish (lower surface) oblanceolate leaves. Arroyo Willow is listed with a wetland indicator status of FACW (Reed 1988). Arroyo Willow Series occurs in seasonally flooded or saturated freshwater wetland habitats, such as floodplains and low-gradient depositions along rivers and streams, and is abundant in marshes, meadows, and springs, at elevations below 1,800 meters. This woodland community forms an intermittent to open canopy less than 10 meters tall, growing over patchy shrub layer of predominantly *Baccharis salicifolia* and variable ground layer.

Associate species of Arroyo Willow Woodland onsite include *Artemisia douglasiana*, *Quercus agrifolia* (Coast Live Oak), *Rhus trilobata* (Skunkbrush), *Salix laevigata* (Red Willow), and *Sambucus mexicana*. An example of Arroyo Willow Woodland is located in the vicinity of Plot M2.

RED WILLOW WOODLAND

Red Willow Woodland, or Red Willow Series (Sawyer and Keeler-Wolf 1995), is dominated by *Salix laevigata*. Red Willow is a winter-deciduous shrub or small tree with bright green (upper surface) lanceolate leaves. Arroyo Willow is not listed with a wetland indicator status; however, this species is probably similar to Arroyo Willow with a wetland indicator status of FACW (Reed 1988). Red Willow



Series occurs in seasonally flooded or saturated freshwater wetland habitats, such as ditches, floodplains, lake edges, and low-gradient depositions along rivers and streams, at elevations below 1,700 meters.

A small dense Red Willow stand was observed onsite in the immediate vicinity of Transect J, while scattered trees of Red Willow were observed about the project site, especially scattered throughout Arroyo Willow Woodland. All willows were burned, but several retained some foliage, which made identification possible. The few scattered associate species observed remaining or (re)sprouting in the willow woodland onsite include *Baccharis salicifolia*, *Distichlis spicata*, *Hirschfeldia incana*, *Sambucus mexicana*, and *Populus fremontii* (Fremont Cottonwood).

Upland Habitat

The upland habitats observed at the Lyons Canyon ranch site are classified and described here as California Annual Grassland, Ruderal Grassland, Coastal Sage Scrub, Chaparral, and Coast Live Oak Woodland.

California Annual Grassland

California Annual Grassland Series (Sawyer and Keeler-Wolf 1995) consists of low herbaceous vegetation that is dominated by introduced annual grasses and is often associated with several native wildflower species, as well as introduced forbs. California Annual Grassland Series is typically dominated by annual grasses of various genera that are primarily of Mediterranean origin, including: *Avena* spp. (oats), *Bromus* spp. (bromes), and *Hordeum* spp. (barley). Because introduced annual grass species have irreversibly invaded the once native perennial stands, they are often referred to as naturalized, and are now considered important California Annual Grassland contributor species (Zedler et al. 1997).

California Annual Grassland Series occurs on all topographic locations, especially gradual slopes, of all slope aspects and occur in deep, well-developed soils, at elevations below 1,200 meters (Sawyer and Keeler-Wolf 1995). Species composition varies among stands, as the associate species may consist of several native herbs (or wildflowers). These wildflowers are important contributors to the ground layer, while emergent trees and shrubs may be present.

Very few native annual herbs were observed contributing to this plant community as most species were burned off during the fire. Several seedlings are sprouting onsite, and the only identifiable scattered native species directly observed in California Annual Grassland onsite include burned or very young Ambrosia acanthicarpa (Burweed), Asclepias fascicularis (Narrowleaf Milkweed), Conyza canadensis (Horseweed), Croton californica (California Croton), Datura wrightii (Jimson Weed), Eucrypta chrysanthemifolia, Heterotheca grandiflora (Telegraph Weed), Lessingia filaginifolia (Cudweed-aster), Lupinus sparsiflorus sp. sparsiflorus (Few-flowered Lupine), and Verbena lasiostachys (Western Verbena). Several additional wildflowers are expected to inhabit this plant community.

California Annual Grassland also typically includes scattered nonnative forbs, such as those listed below in the Ruderal Grassland description. Only when California Annual Grassland becomes invaded, dominated, and/or colonized by one or more introduced/invasive plant species is it classified as Ruderal.

Ruderal Grassland

Ruderal Grassland Series is typically in early successional stages resulting from severe disturbance by natural or human causes, and/or is due to recurrent disturbance. These areas are dominated by pioneering herbaceous plants that readily colonize disturbed ground. The ability of exotic species to invade disturbed areas arises from their relationship to old-world ancestors that have co-existed with humans for millennia, and thus are more adapted to exploit disturbed land. Ruderal communities are typically a threat to regional biodiversity since they continually distribute nonnative propagules into native plant communities. These exotic species can colonize natural disturbances, such as burns, and typically can successfully compete with the more desirable natives. (Zedler et al. 1997.)



Many of the same grass species of California Annual Grassland Series are often abundant in Ruderal Grassland Series; however, Ruderal Grassland Series is dominated by introduced and often invasive plant species. The predominant invasive plant species observed throughout the burned project site is *Silybum marianum*, while other invasive species observed include *Lactuca serriola* (Prickly Wild Lettuce), *Medicago polymorpha*, *Nicotiana glauca* (Tree Tobacco), and *Picris echioides* (Prickly Ox-tongue).

Coastal Sage Scrub

Coastal Sage Scrub is a shrubland dominated by facultative drought-deciduous, low-growing, soft-leaved, and grayish-green (malacophyllus) shrubs and subshrubs. Coastal Sage Scrub plant series typically exhibit a patchy distribution, often in close association with areas inhabited by chaparral habitats. At one time, the Santa Clarita Valley area, supported the region's most extensive development of sage and sagebrush scrub plant communities prior to urbanization. Coastal Sage Scrub is a community at risk, with approximately 90 percent of it already lost to development (urban and agriculture) and that very little of it has been protected by any mechanisms, such as enforceable conservation easements (Davis et al. 1985). (Boyd 1999.)

Due to stand variations, Coastal Sage Scrub is often considered part of a collection of species-specific plant series (Sawyer and Keeler-Wolf 1995). The five most common sage and sagebrush scrub series described for the Santa Clarita Valley area include: California Sagebrush Series, Black Sage Series, Purple Sage Series, White Sage Series, and Mixed Sage Series (Boyd 1999).

Mixed Sage Series, which is described by Sawyer and Keeler-Wolf (1995), is a common and representative plant series of Coastal Sage Scrub collection. Mixed Sage Series includes at least two species of *Salvia* (or sage, typically *S. mellifera*, *S. apiana* [White Sage], and/or *S. leucophylla* [Purple Sage]) with an equal canopy contribution by *Artemisia californica*. No single species or pair of species can dominate stands of this series; instead, three or more must equally share commonness and cover. Mixed Sage Series forms an intermittent to continuous canopy over a variable ground layer, and grows on sandy, rocky, shallow soils of upland slopes at elevations below 1,200 meters. (Sawyer and Keeler-Wolf 1995.)

The (burned) identifiable, native shrub and perennial herb species observed contributing to Coastal Sage Scrub at Lyons Canyon Ranch include the following: Artemisia californica, Artemisia tridentata ssp. tridentata (Great basin Sagebrush), Chlorogalum pomeridianum (Soap Plant), Dichelostemma capitatum (Blue Dicks), Ericameria ericoides (Mock Heather), Eriogonum fasciculatum var. polifolium (Hoary California Buckwheat), Hazardia squarrosa (Sawtooth Goldenbush), Lessingia filaginifolia, Leymus condensatus, Marah macrocarpus, Mimulus longiflorus (Bush Monkeyflower), Paeonia californica (California Peony), Salvia leucophylla, S. mellifera, Sanicula crassicaulis var. crassicaulis (Pacific Sanicle), and Yucca whipplei (Our Lord's Candle).

Chaparral

Chaparral is a type of shrubland that is dominated by evergreen shrubs with small, thick, leathery, dark green, sclerophyllous leaves. The shrubs of chaparral are relatively tall and dense, and are adapted to periodic wildfires by stump sprouting or by germination from a dormant seed bank. These evergreen shrubs are also adapted to drought by deep extensive root systems, while their small thick leaf structure prevents permanent damage from moisture loss (Zedler et al. 1997). Many typical Coastal Sage Scrub species also grow intermixed as associates with chaparral species. Chaparral typically occurs on moderate to steep south-facing slopes with dry, rocky, shallow soils, becoming more abundant with higher elevations where temperatures are lower and moisture supplies are more ample.

The (burned) identifiable, native shrub species observed as dominants in the Chaparral stands at Lyons Canyon Ranch include the following: *Adenostoma fasciculatum* (Chamise), *Rhus ovata* (Sugar Bush), *Arctostaphylos glauca* (Bigberry Manzanita), *Ceanothus crassifolius* var. *crassifolius* (Hoary-leaf Ceanothus), *Eriodictyon crassifolium* (Yerba Santa), *Eriogonum fasciculatum* var. *polifolium*, *Heteromeles*



arbutifolia (Toyon), Malosma laurina (Laurelleaf Sumac), and Yucca whipplei. Several understory shrubs and herbs listed for Coastal Sage Scrub are expected as associates in Chaparral plant communities onsite.

California Walnut Woodland

California Walnut Woodland, or California Walnut Series (Sawyer and Keeler-Wolf 1995), is dominated by *Juglans californica* var. *californica* (Southern California Black Walnut), a broad-leaved winter-deciduous, monoecious tree. This walnut species is listed with a wetland indicator status of FAC (Reed 1988). California Walnut Series forms an open to closed canopy (less than 10 meters tall) growing over a common or infrequent shrub stratum and a sparse or grassy ground layer. This habitat requires deep, shale-derived, intermittently flooded/saturated soils of freshwater riparian corridors, floodplains, incised canyons, seeps, and stream or riverbanks at elevations between 150 and 900 meters.

Juglans californica is an uncommon endemic species, ranging from coastal southern California from Santa Barbara County to Los Angeles County. *J. californica* is a CNPS List 4 (limited distribution) and has a CNPS R-E-D (Rare-Endangerment-Distribution) Code of 1-2-3 ([1] Rare, but low potential for extinction-[2] Endangered in a portion of its range-[3] Endemic to California) (CNPS 2001). California Walnut Woodland is a much fragmented, declining natural community, and it is threatened by urbanization and grazing, which inhibit natural reproduction.

California Walnut Woodland was observed as an open canopy consisting of several large, mature trees growing over an understory of associate shrubs and herbs including *Artemisia californica*, *Brickellia californica* (California Brickellbush), *Dichelostemma capitatum*, *Hazardia squarrosa*, *Leymus condensatus*, *Lupinus succulentus* (Fleshy Lupine), *Marah macrocarpus*, *Salvia leucophylla*, and *S. mellifera*. California Walnut Woodland was observed near (upstream from) Transect BI.

Coast Live Oak Woodland

Coast Live Oak Woodland, or Coast Live Oak Series (Sawyer & Keeler-Wolf 1995), is dominated by *Quercus agrifolia* var. *agrifolia*, which is a broad-leaved, evergreen, wide-topped tree with furrowed, dark gray bark and weakly spine-toothed, convex, dark green leaves. *Q. agrifolia* is the most widely distributed species of the evergreen oaks, and it is capable of achieving large size and old age (Zedler et al. 1997). Coast Live Oak Series occurs predominantly on steep slopes and on raised stream banks and terraces at elevations below 1,200 meters. It forms a continuous to open 30-meter tall canopy, growing over an understory of occasional shrubs and an herbaceous ground layer, and it requires sandstone or shale-derived soils of elevations below 1,200 meters. Coast Live Oak Woodland was observed and classified as three different plant communities at the Lyons Canyon ranch project site:

- (1) Upland Coast Live Oak Woodland (the most common oak woodland) in which *Quercus agrifolia* forms a closed to intermittent canopy with a sparse to intermittent understory of Coastal Sage Scrub species;
- (2) Coast Live Oak Savannah in which *Q. agrifolia* forms an open canopy with a groundlayer understory of predominantly California Annual Grassland contributors; and
- (3) Coast Live Oak Riparian Woodland in which *Q. agrifolia* is growing along and contributing to the riparian corridor as an intermittent canopy with a sparse understory of riparian and Coastal Sage Scrub plant species (an example of Coast Live Oak Riparian Woodland is located in the vicinity of oak tree tag number 1627, near Plot N1).

Quercus lobata (Valley Oak) was observed onsite as a scattered associate species to the Coast Live Oak Woodland plant communities, especially in the lower elevational areas of the project site.



MAPPED SOIL UNITS

The Soil Conservation Service (SCS) *Soil Survey for the Antelope Valley Area, California* (Woodruff et al. 1970) indicates that the mapped soil units, in the vicinity of the wetland delineation at the Lyons Canyon Ranch project site, include Castaic Series and Yolo Series. These soil types are confirmed mapped soil units for several plots of the wetland delineation survey area. These mapped soil units are described according to Woodruff et al. (1970) in the following subsections. Riverwash is a nonsoil that was also observed/found at several wetland delineation data points onsite, and is described below as well.

Castaic Series

Castaic Series consists of well-drained soils that formed in material from soft shale and sandstone. These slopes are on uplands, and slopes range from 2 to 65 percent. The vegetation is mainly grasses and forbs; however, *Nassella* spp. is scattered in patches and scrub species grow in patches on north slopes. Elevations range from 1,250 to 1,500 feet. Castaic soils are associated with Balcom and Saugus soils. The Castaic Series soil units mapped at the Lyons Canyon Ranch project site are Castaic-Balcom Silty Clay Loams, 30 to 50 percent slopes, eroded (CmF2); and Castaic and Saugus Soils, 30 to 65 percent slopes, severely eroded (CnG3).

CmF2 is in the southwestern part of the survey area near Castaic Junction. This complex is 60 percent Castaic silty clay loam and 40 percent Balcom silty clay loam. A CmF2 typical profile is described as an example of the Castaic Series soil units, where the surface layer is pale-brown (10YR6/3, or dark brown 10YR4/3 moist) silty clay loam to about nine inches thick. Below is yellowish-brown (10YR5/4, or dark yellowish-brown 10YR4/4 moist) silty clay loam from approximately 9 to 26 inches deep, underlain by yellowish-brown (10YR5/4) soft shale and sandstone at a depth of about 26 inches.

CnG3 is an undifferentiated group of soils that is 35 percent Castaic silty clay loam and 30 percent Saugus loam. Included are exposed areas of soft shale and conglomerate making up as much as ten percent, and areas of Balcom silty clay loam making up as much as 25 percent. Areas of CnG3 are cut by many intermittent, very deep drainage channels with narrow V-shaped valleys. Soil slipping is common, and geologic erosion is active. During heavy rainstorms, much silt is washed from these soils.

Yolo Series

Yolo Series soils are well-drained soils that have formed in sedimentary alluvial fans. Slopes are zero to nine percent, grasses and oaks make up the vegetation, and elevations range from 1,175 to 1,200 feet. The Yolo Series mapped soil units at the Lyons Canyon Ranch project site include Yolo Loam, 0 to 2 percent slopes (YoA); and Yolo Loam, 2 to 9 percent slopes (YoC).

YoA is on alluvial fans near Newhall and Saugus. A YoA typical profile is described as an example of the Yolo Series soil units (0.4 mile east of I5 and Lyons Canon Road), where the surface layer is grayish-brown (10YR5/2, or very dark grayish-brown 10YR3/2 moist) loam to about six inches thick. Below is grayish-brown (10YR5/2, or very dark grayish-brown 10YR3/2 moist) loam from approximately 6 to 18 inches deep, underlain by yellowish-brown (10YR6/4, or yellowish-brown 10YR5/4 moist) loam at a depth of about 36 inches. Permeability is moderate, fertility is high, runoff is very slow, and the hazard of erosion is none to slight.

YoC is on fairly narrow alluvial fans near Newhall and Saugus. Slopes range from two to six percent in most places. Runoff is slight to moderate, and the hazard of erosion is slow to medium. Included in YoC are areas at the upper alluvial fan edges with slopes of 10 to 12 percent. Also included are small areas with a surface layer of sandy loam or pebbles and stones.

Delineation of Jurisdictional Waters and Riparian Habitats for Lyons Canyon Ranch Project No. 03-0211 June 2004



Riverwash

Riverwash generally occurs within the bed of intermittent streams, and consists of highly stratified, water-deposited layers of stony and gravely sand that contains relatively small amounts of silt and clay. It is characterized as having high permeability, but is present as the result of frequent and regular fluvial processes. Riverwash is frequently inundated during high water flow immediately following storms, where fresh deposits of alluvium are laid down and removed as the result of streambank erosion. Riverwash is subject to frequent disturbance, such as scouring and deposition, and the development and establishment of riparian vegetation is severely limited. It is considered hydric by the National Resource Conservation District (1992). (Woodruff et al. 1970, Edwards et al. 1970.)



SECTION III. REGULATORY REQUIREMENTS

Wetlands such as freshwater stream channels are considered sensitive and declining by several regulatory agencies including CDFG and the U.S. Fish and Wildlife Service (USFWS). Stream channels and banks are specifically addressed by the California Fish and Game Code Section 1600 *et seq.* (Streambed Alteration Agreement). Waters of the U.S., including stream channels and wetlands, fall under the jurisdiction of the Corps under Section 404 of the Clean Water Act.

DEFINITIONS

Several agencies have jurisdiction over, or policies regarding, waters and/or wetlands, including the Corps, State Water Resources Control Board (SWRCB), CDFG, and County of Los Angeles. Each agency or jurisdiction has slightly different definitions for wetlands or descriptions of their policies regarding them. For the Lyons Canyon Ranch project, the Corps and SWRCB use the same definition for waters of the U.S. and wetlands as they apply to the Clean Water Act. The CDFG uses a broader definition under Section 1600 *et seg.* of the California Fish and Game Code.

Portions of the project site fall within the jurisdiction of one or more agencies that regulate activities in wetlands such as Lyon Canyon Creek. Waters of the U.S., including wetlands, are within the jurisdiction of the Corps and SWRCB pursuant to Sections 404 and 401 of the Clean Water Act, respectively. Waters of the State are regulated by the CDFG pursuant to Section 1600 *et seq.* of the California Fish and Game Code. Certain floodways within Los Angeles County are regulated by the Los Angeles County Flood Control and Conservation District.

CORPS JURISDICTION

As stated above, waters of the U.S., including wetlands, are under Corps jurisdiction of the Corps pursuant the Clean Water Act, and discharging dredge or fill material into waters of the U.S. requires a permit from the Corps. Certain activities are already covered under a number of General permits, known as General (Nationwide) Permits. Activities not covered by the existing Nationwide Permits require an application for an individual permit from the Corps.

Waters of the United States

The term "waters of the United States" means:

- "(1) All waters, which are currently used, were used in the past, or may be susceptible to use in interstate or foreign commerce, including all waters that are subject to ebb and flow of the tide;
- (2) All interstate waters including interstate wetlands;
- (3) All other waters such as intrastate lakes, rivers, streams (including intermittent streams), mudflats, sandflats, wetlands, sloughs, prairie potholes, wet meadows, playa lakes, or natural ponds where the use, degradation, or destruction of which could affect interstate or foreign commerce, including any such waters:
 - (i) Which are or could be used by interstate or foreign travelers for recreational or other purposes;
 - (ii) From which fish or shellfish are or could be taken and sold in interstate or foreign commerce;
 - (iii) Which are used, or could be used, for industrial purposes by industries in interstate commerce; or



- (iv) Including all impoundments of waters, otherwise defined as waters of the U.S., under the definition:
- (5) Tributaries of waters identified in paragraphs (a)(1)-(4) of this section;
- (6) The territorial seas; and
- (7) Wetlands adjacent to waters (other than waters that are themselves wetlands) identified in paragraphs (a)(1)-(6) of this section.
- (8) Waters of the U.S. do not included prior converted cropland. Notwithstanding the determination of an area's status as prior converted cropland by any other federal agency, for the purposes of the Clean Water Act, the final authority regarding Clean Water Act jurisdiction remains with EPA."

Basically, areas exhibiting clearly defined bed and banks of water courses with evidence of periodic or regular erosion and/or deposition by water are considered to be waters of the U.S., and are under the jurisdiction of the Corps.

Wetlands

The Corps (Environmental Laboratory 1987) defines wetlands as:

"Those areas that are inundated or saturated by surface or ground water at a frequency and duration sufficient to support, and that under normal circumstances do support, a prevalence of vegetation typically adapted for life in saturated soil conditions. Wetlands generally include swamps, marshes, bogs, and similar areas".

The U.S. Fish and Wildlife Service's wetland classification system (Cowardin et al. 1979) is as follows:

"Wetlands are lands transitional between terrestrial and aquatic systems where the water table is usually at or near the surface or the land is covered by shallow water. For purposes of this classification, wetlands must have one or more of the following attributes: (1) at least periodically, the land supports predominantly hydrophytes; (2) the substrate is predominantly undrained hydric soil; and (3) the substrate is non-soil and is saturated with water, or covered by shallow water, at some time during the growing season of each year."

Wetlands are defined in the California Coastal Act (California Coastal Commission 1981) as:

"Land which [sic] may be covered periodically, or permanently, with shallow water and includes saltwater marshes, freshwater marshes, open or closed brackish water marshes, swamps, mudflats, and fens."

Note: The project site is not within the coastal zone; however, the wetlands definition included within the California Coastal Act is generally accepted and adopted as the definition used statewide.

The California Fish and Game Commission, and the California Department of Fish and Game, have adopted the USFWS definition for wetlands (Lollock 1987):

"When all three indicators (i.e., hydric soils, wetland vegetation, and hydrology) are present, the presumption of wetland existence shall be conclusive. Where less than three indicators are present, policy application shall be supported by the demonstrable use of wetland areas by wetland associated fish or wildlife resources, related biological activity, and wetland habitat values. The USFWS wetland classification system should be applied by professionals trained in its methodology."

Furthermore, the Keene-Nejedly California Wetlands Preservation Act of 1976, Section 5812 of the Public Resources Code, defines wetlands as:

"(a) 'Wetlands' means streams, channels, lakes, reservoirs, bays, estuaries, lagoons, marshes, and the lands underlying and adjoining such waters, whether permanently or



intermittently submerged, to the extent that such waters and lands support and contain significant fish, wildlife, recreational, aesthetic, or scientific resources."

WETLAND JURISDICTION CRITERIA

To be a wetland as defined by the Corps, the wetland must posses the following three general diagnostic environmental characteristics:

- 1. **Hydrophytic Vegetation**. The prevalent vegetation consists of macrophytes that are typically adapted to areas having hydrologic and soil conditions described in wetland definitions above.
- 2. **Hydric Soil.** Soils are present and have been classified as hydric, or they possess characteristics that are associated with reducing soil conditions.
- 3. **Hydrology.** The area is inundated either permanently or periodically at mean water depths less than or equal to two meters (6.6 feet), or the soil is saturated to the surface at some time during the growing season of the prevalent vegetation.

One or more indicators must be found positive for each of the *three wetland criteria* at the site before it can be considered a jurisdictional wetland for the purpose of the Clean Water Act. However, CDFG requires that one or more positive indicators must be found for only *one of the three wetland criteria* to be considered a jurisdictional wetland for the purpose of state regulations.

CDFG STREAMBED ALTERATION AGREEMENT

The following paragraphs are taken directly from CDFG's *A Field Guide to Lake and Streambed Alteration Agreements* (CDFG 1992) documentation.

"The California Fish and Game Code (FGC) sections 1601-1607 establish a fee-based process to ensure that projects conducted in and around lakes, rivers, or streams do not adversely impact fish and wildlife resources. When adverse impacts cannot be avoided, the process also ensures that adequate mitigation and/or compensation is provided for project impacts. It is the negotiation of a legally binding agreement between a project proponent and the CDFG, which contains the measures the project proponent must implement in order to avoid or mitigate any adverse impacts to fish and wildlife resources. The program developed by the Department, to implement this process, is generally referred to as the Streambed Alteration Agreement Program."

"Sections 1601 and 1603 of the FGC are the primary operative sections with regards to the developing Streambed Alteration Agreements. FGC Section 1601 regulates the agreement process for projects proposed by state or local government agencies or public utilities, while Section 1603 regulates the agreement process for projects proposed by all private projects, private Timber Harvest Plans (THPs), and federal projects without a state agency sponsor."

FGC Section 1601 is specifically concerned with any project proposed by a state or local government agency or public utility, which:

"...will divert, obstruct, or change the natural flow, bed, channel, or bank of any river, stream, or lake designated by the Department, in which there is at any time an existing fish or wildlife resource, or from which these resources derive benefit, or (any project which) will use material from the streambeds designated by the Department..."

Western Pacific Housing will be required to apply for a Streambed Alteration Agreement, pursuant to Section 1601.



SECTION IV. METHODOLOGY

This section provides the methods used by David Magney Environmental Consulting (DMEC) to delineate waters of the U.S., including wetlands, at the Lyons Canyon Ranch project site. Section III includes a discussion of the general delineation approach, lists the references cited and followed for habitat classification, and provides a detailed analysis of the wetland delineation criteria assessed by DMEC biologists.

GENERAL APPROACH

DMEC followed Corps methods (described below) to determine the area of the project site under Corps jurisdiction. In addition, CDFG jurisdictional areas were identified pursuant to California Fish and Game Code regulations and state policies. The entire Lyons Canyon project site was surveyed for waters of the U.S. and riparian habitats to determine what waters and habitats are likely to be affected by the proposed Lyons Canyon Ranch development. The Lyons Canyon Ranch landscape was evaluated to generally classify the various plant communities that are located in the immediate vicinity of the creek channels, as well as those plant communities inhabiting the surrounding upland areas of the project site. To determine the extent of habitats qualifying as jurisdictional waters and wetlands, riparian habitats were delineated, and the area of each identified habitat was calculated.

HABITAT CLASSIFICATION

The habitat types of the study area, and the plant communities making up those habitats, were assessed and classified according to CDFG's *Preliminary Descriptions of the Terrestrial Natural Communities of California* (Holland 1986), and California Native Plant Society's *A Manual of California Vegetation* (Sawyer and Keeler-Wolf 1995). All wetland habitat types were cross-referenced according to the USFWS *Classification of Wetlands and Deepwater Habitats of North America* (Cowardin et al. 1979).

DELINEATING WATERS OF THE UNITED STATES

Waters of the U.S., as defined by Section 404 of the Clean Water Act (33CFR 328.3) and described above in the previous section, were delineated within the study area. Aerial photographs, topographic maps, general site observations, and wetland delineation results were used to define jurisdictional boundaries within the project site.

Data points (plots) were established in various locations along Lyon Canyon Creek and its unnamed tributaries to examine vegetation, soils, and hydrology of each selected site. All plots of the study area were examined according to the *Corps of Engineers Wetlands Delineation Manual* (Environmental Laboratory 1987). Jurisdictional wetlands (for Corps regulatory purposes) must possess one or more indicators for all three wetland criteria, including (1) indicator(s) that the plot area is dominated by hydrophytic vegetation, (2) indicator(s) that wetland hydrology is present, and (3) indicator(s) that hydric soil conditions are present.

CDFG regulations and policy require only one of these three criteria to be present in order to be considered a wetland pursuant to state regulations. Information on these parameters was recorded on data forms for routine wetland determinations, which are included as Appendix A, Lyons Canyon Ranch Routine Wetland Determination Field Data Forms.



Wetland Delineation

David Magney, Cher Batchelor, Kenneth Niessen, and Daniel Brenner performed the delineation of jurisdictional waters and wetlands. These DMEC biologists gathered data from 234 established soil plots, according to the Corps' 1987 *Manual for Delineating Jurisdictional Wetlands* (Engineering Laboratory 1987) (Figure 3, Wetland Delineation Plots Surveyed for the Lyons Canyon Ranch Project Site). The 234 soil plots were established along 45 transects across the width of several portions of Lyon Canyon Creek and several of its tributaries onsite on the following dates:

Transects	Survey Date		
A through E	10 December 2003		
F through H	17 December 2003		
I through P	19 December 2003		
Q through U	21 January 2004		
V through BG	23 January 2004		
BH through BS	30 January 2004		
BS through CD	23 February 2004		
Verification	20 May 2004		

These transects and data points were surveyed to gather wetland data on soils, hydrology, and vegetation (defined below in Wetland Criteria) for determining the limits of Corps jurisdiction pursuant to the Clean Water Act.

Corps Jurisdictional waters of the U.S. status was determined by the presence of (or evidence of) one or more positive indicators of wetland hydrology, indicated predominantly by standing or flowing water and/or a well-defined channel bed and bank.

Corps jurisdictional wetlands must possess one or more positive indicators for all three wetland criteria, including (1) hydrophytic vegetation, (2) wetland hydrology, and (3) hydric soil conditions. However, in Atypical Situations and problem areas, such as with Lyons Canyon Ranch, all three wetland parameters need not be met, since one or more of those parameters may not be evident (see the Atypical Situation subsection on Page 28). Initially, all data were collected in the field by determining the presence (or absence) for all three wetland parameters. However, since the Lyons Canyon project site has been determined to be in an Atypical Situation, not all three wetland criteria need be met at specific data points to be considered a wetland. Therefore, once the data could be analyzed in the lab, and photographic interpretation could be conducted, the results of the Atypical Situation analysis could then be presented.

CDFG jurisdiction was determined by the presence of one or more positive indicators for any one of the three wetland criteria.

DMEC biologists also collected floristic, habitat, and wildlife resource data within the entire boundaries of the project site, including documenting any special-status species that may have been observed or detected onsite. Data collected during the wetland delineation is provided as Appendix A, Lyons Canyon Ranch Routine Wetland Determination Field Data Forms, at the end of this report. Topography is considered in wetland boundary determination when diagnostics exist as hydrologic confinements. Total areas of wetland habitats were calculated using delineated lines, points, and polygons using ArcView 3.3 GIS software and onsite measurements. Delineation data points and stream thalwegs were delineated using Garmin eTrex GPS units.





Lyon Canyon Creek, 10 December 2003, DMEC delineating Transect B plots.



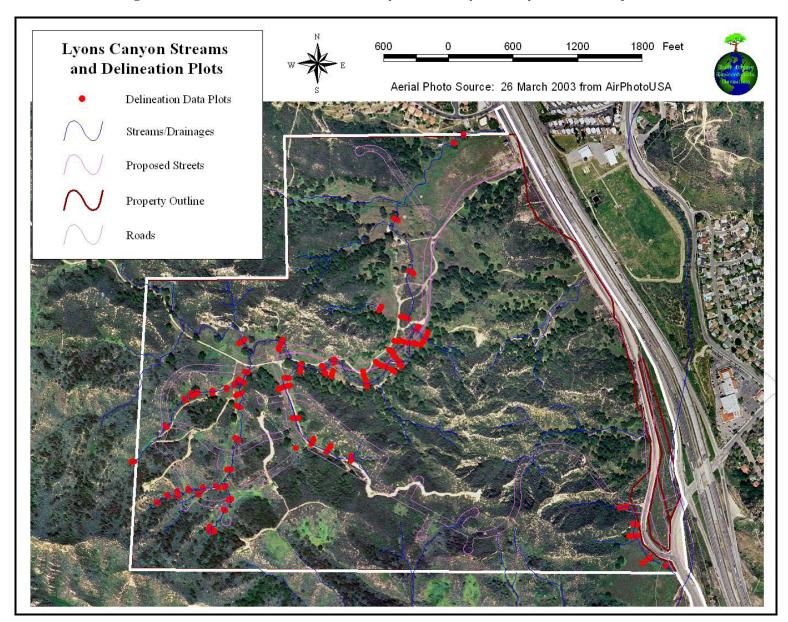
Lyon Canyon Creek, 10 December 2003, DMEC delineating Transect I plots.



Lyons Canyon Ranch, 23 February 2004, DMEC delineating Transect BT plots.



Figure 3. Wetland Delineation Plots Surveyed for the Lyons Canyon Ranch Project Site





Wetland Criteria

The Corps, under Section 404 of the Clean Water Act, defines a wetland as possessing the following three general diagnostic environmental characteristics during the growing season: (1) hydrophytic vegetation, (2) hydric soils, and (3) wetland hydrology. The Corps requires that one or more indicators, for each of the three wetland criteria, be met in order for an area in question to be considered a jurisdictional wetland. This requirement for the presence of all three environmental conditions does not apply in Atypical Situations and in problem areas; therefore, all three wetland parameters need not be met for most portions of Lyons Canyon Ranch since most of the property is in an Atypical Situation (see Atypical Situation subsection on Page 28).

The CDFG Streambed Alteration Agreement requires that only one of these three criteria be satisfied in order for an area in question to be considered a jurisdictional wetland for the purpose of state regulations. These wetland criteria are discussed in detail below.

Hydrophytic Vegetation

Under normal circumstances and where an Atypical Situation does not exist, one of the three criteria necessary for wetland consideration is that the vegetation must be dominated by hydrophytic plant species. Hydrophytic vegetation is defined as the sum total of macrophytic plant life that occurs in areas where the frequency and duration of inundation or soil saturation produce permanently or periodically saturated soils of sufficient duration to exert a controlling influence on the plant species present (or plants typically adapted to growing in areas possessing hydrologic conditions and saturated soils). Emphasis is placed on the assemblage of plant species that exert a controlling influence on the character of the plant community, rather than on indicator species. Vegetation is considered to be hydrophytic when more than 50 percent of the dominant plant species of all vegetative strata have a Wetland Indicator Status of Facultative (FAC), Facultative Wetland (FACW), or Obligate Wetland (OBL), according to the *National List of Wetland Plants* (Reed 1988). (Environmental Laboratory 1987.)

Since most of Lyons Canyon Ranch was burned in October 2003 and since portions of the site were graded, much of the vegetation was rendered predominantly unidentifiable. Therefore, the wetland delineation was conducted as an Atypical Situation. Under an Atypical Situation, the requirement for the presence of hydrophytic vegetation does not apply (see the Atypical Situation subsection on Page 28).

All plant species observed at each soil plot were recorded on the field data forms, and the percent relative cover and the Wetland Indicator Status of each species was indicated. Since all vegetation onsite had recently been burned by the Simi Wildfire of October 2003, DMEC recorded all species remaining and (re)sprouting in the vicinity of each plot that could be identified to at least the genus level. Since all species were recorded at each plot (not just dominants), DMEC suggests that all species at a particular plot are considered dominant species if they have a percent relative cover value of 20 percent or more. Therefore, more than 50 percent of the plant species assigned a 20 percent relative cover or more at each soil plot had to possess a Wetland Indicator Status of FAC, FACW, or OBL in order for DMEC to determine that a plot is dominated by hydrophytic vegetation.

Hydric Soil

Hydric soil is another required criterion necessary for wetland consideration. Soils must be present and must be classified as hydric, which includes indicators such as soils consisting of thick organic layers, gleying, or low chroma soil matrix; or, existing materials possess characteristics that are associated with reducing soil conditions. In accordance with the *Corps of Engineers Wetlands Delineation Manual*, soil pits were examined at several selected locations within Lyons Canyon Ranch. Soils were generally determined to be hydric if they possessed thick organic layers, gleying, or low chroma soil matrix (chroma of 2 or less with bright mottles, or matrix chroma of 1 or less). Soils data collected at each soil plot onsite includes soil texture, soil color (moist), hydric indicators, and evidence of soil saturation for long duration.



Wetland Hydrology

The third required criterion necessary for wetland consideration is wetland hydrology. Hydrologic conditions are present if one of the following three criteria is met: (1) the area is inundated either permanently or periodically at mean water depths less than or equal to 6.6 feet; (2) the soil is saturated to the surface at some time during the growing season of the prevalent vegetation; or (3) the area at least shows evidence of drainage patterns and/or oxidized root channels. Hydrology of the selected locations within the study area was evaluated through direct observation of surface water, soil moisture, groundwater depth, evidence of drainage patterns, and oxidized root channels.

ATYPICAL SITUATION

According to the *Corps of Engineers Wetlands Delineation Manual*, an Atypical Situation exists when positive indicators of hydrophytic vegetation, hydric soils, and/or wetland hydrology could not be determined due to effects of recent human activities (unauthorized activities or man-induced wetlands) or natural events (fire, avalanches, volcanic activity, changing river courses). When any of these types of situations occurs, normal application of the wetland determination methods will lead to the conclusion that the area is not a wetland because positive wetland indicators for at least one of the three parameters will be absent. (Engineering Laboratory 1987.)

The Lyons Canyon project site is determined to be in an "Atypical Situation" for determining wetlands as a result of the October 2003 Simi Wildfire, which has significantly altered the vegetation onsite. The fire has burned all vegetation onsite and has at least temporarily, eliminated several species from the project site. Several plant species remaining onsite after the fire (mostly only stumps and stems) are unidentifiable to the genus level. Furthermore, the (re)sprouting perennial herb stems and shrub stumps, and sprouting annual herb/grass seedlings, observed onsite are predominantly unidentifiable. This alteration to the vegetation onsite has created a situation where positive indicators for hydrophytic vegetation determinations are absent due to the significant natural vegetation clearing. Hydrophytic plant species are not being represented onsite as they would have been prior to the wildfire/disturbance. In addition, various activities have altered the soils and hydrology in a few locations onsite. This alteration may have created a situation that hinders positive indicators for hydric soil determinations, due to soil layers being buried or significantly altered. Most of the recent disturbance activities appear to have been related to fire fighting activities in late October 2003.

DMEC surveyed 234 sampling plots at the project site. The survey results and wetland determinations in the following section are based on the data collected in the field and are based on DMEC's Atypical Situation investigation. Vegetation existing onsite prior to the wildfire was investigated in order to make Atypical Situation wetland determinations according to the *Corps of Engineers Wetlands Delineation Manual* (Engineering Laboratory 1987). Aerial photographs were analyzed using photographic interpretation methods for determining the types of vegetation that existed onsite prior to any recent disturbances, including the fire. *Baccharis salicifolia, Sambucus mexicana,* and *Distichlis spicata* are easily recognized in aerial photographs and aided in the process of making Atypical Situation vegetation determinations. The *Corps Wetland Delineation Manual* Data Form 3 for Atypical Situations is provided as Appendix C.



Burned Baccharis salicifolia (Mulefat - FACW) in Lyon Canyon Creek, 10 December 2003, Transect K.



SECTION V. RESULTS

This section discusses the jurisdictional waters determinations based on data gathered in the field during the wetland delineation, and provides a summary table of those results.

CORPS JURISDICTIONAL WATERS DETERMINATION

This section provides a discussion of the findings of the wetland delineation and presents the Corps jurisdictional determinations of waters of the U.S., including wetlands, currently present at the Lyons Canyon Ranch project site. The results are based on, and supported by, findings at each surveyed data point for each of the three wetland criteria, as described above in the previous section and as required by Corps wetland delineation manual.

Table 3, Lyons Canyon Ranch Surveyed Data Points and Wetland Delineation Determinations, is a summary table of all determinations made for 234 sampling plots that have been surveyed at the project site. Table 3 provides the plot number, the determinations for all three wetland criteria (vegetation, hydrology, and soils), and the jurisdictional status assigned to each plot based on those wetland criteria determinations.

It should be noted that the Lyons Canyon project site has been determined to be in an Atypical Situation (Engineering Laboratory 1987) for determining wetlands as a result of the October 2003 Simi Wildfire, which has significantly altered the vegetation onsite. In addition, several locations have been altered due to grading activities, which has altered not only the vegetation onsite, but may have buried positive indicators hydric soils as well.

Initially, all data were collected in the field by determining the presence (or absence) for all three wetland parameters. However, since much of the Lyons Canyon Ranch project site has been determined to be an Atypical Situation, not all three wetland criteria need be met at specific data points to be considered a wetland. Therefore, once the data could be analyzed in the lab, and photographic interpretation could be conducted, the results of the Atypical Situation analysis could then be presented.

Table 3 presents all Atypical Situation wetland delineation results determined by the collected field data and by the Atypical Situation investigations, which were conducted according to the *Corps of Engineers Wetlands Delineation Manual* (Engineering Laboratory 1987). The Corps Wetland Delineation Manual Data Form 3 for Atypical Situations is provided as Appendix C at the end of this report, which indicates the plots for which the vegetation determination changed as a result of the Atypical Situation analysis.

The total length of Corps jurisdictional watercourses is approximately 33,834.2 linear feet (28,723.8 linear feet outside of jurisdictional wetlands). The total Corps jurisdictional waters and wetlands area onsite is approximately 9.10 acres, including approximately 4.35 acres of Corps jurisdictional waters of the U.S. and approximately 4.75 acres of Corps jurisdictional wetlands. Figure 4, Lyons Canyon Ranch Corps Jurisdictional Waters of the U.S., Including Wetlands, illustrates the Corps jurisdictional area and wetland plots determined from the field wetland delineation surveys conducted onsite, and by aerial photographic interpretation.

The Corps jurisdictional waters of the U.S. were calculated by measuring the stream lengths (of all drainages onsite) outside of jurisdictional wetlands by an average width of 6.7 feet for a total area of 4.35 acres. Stream channel widths were obtained by periodic onsite field measurements of channel widths along representative reaches of each drainage type (bottomland channels and headwaters drainages).

Appendix B, Wetland Delineation Maps, includes large-scale maps of the surveyed wetland delineation plots.



Corps Jurisdictional Waters of the U.S.

For the purpose of this project, areas of waters of the U.S. under Corps jurisdiction include the bed and banks of Lyon Canyon Creek and its unnamed tributaries and associated wetlands. Table 3 shows that of the 234 plots surveyed, 123 plots (53%) are determined to satisfy criteria as Corps jurisdictional waters of the U.S. These 123 survey plots have at least positive indicators of wetland hydrology.

Of the 33,834.2 total linear feet of Corps jurisdictional watercourses, approximately 28,723.8 linear feet of the waters are within Corps jurisdictional wetlands. From these linear feet calculations, an average width (based on periodic stream width measurements) of 6.7 feet was used to calculate the area of Corps jurisdictional waters of the U.S. existing onsite.

Table 3. Lyons Canyon Ranch Surveyed Data Points and Wetland Delineation Determinations

Transect ⁵	Plot	Plot			Determinations			
	Ī	Vegetation	Hydrology	Soils	Waters of U.S.	Wetland	CDFG	
A	1	No	Yes	Yes	Yes	No	Yes	
A	2	No	No	No	No	No	No	
В	1	No	Yes	Yes	Yes	No	Yes	
В	2	No	Yes	Yes	Yes	No	Yes	
В	3	No	No	No	No	No	No	
C	1	Yes	No	No	No	No	Yes	
С	2	No	Yes	No	Yes	No	Yes	
С	3	No	No	No	No	No	No	
D	1	Yes	Yes	Yes	Yes	Yes	Yes	
D	2	Yes	Yes	Yes	Yes	Yes	Yes	
D	3	Yes	Yes	Yes	Yes	Yes	Yes	
D	4	Yes	Yes	Yes	Yes	Yes	Yes	
Е	1	Yes	Yes	Yes	Yes	Yes	Yes	
Е	2	Yes	Yes	Yes	Yes	Yes	Yes	
Е	3	Yes	Yes	Yes	Yes	Yes	Yes	
Е	4	Yes	No	No	No	No	Yes	
F	1	Yes	No	No	No	No	Yes	
F	2	Yes	No	No	No	No	Yes	
F	3	No	Yes	Yes	Yes	No	Yes	
F	4	Yes	Yes	Yes	Yes	Yes	Yes	
F	5	No	No	No	No	No	No	
G	1	No	No	No	No	No	No	
G	2	Yes	No	No	No	No	Yes	
G	3	Yes	Yes	Yes	Yes	Yes	Yes	
G	4	Yes	Yes	Yes	Yes	Yes	Yes	
G	5	Yes	No	No	No	No	Yes	
G	6	Yes	Yes	Yes	Yes	Yes	Yes	
G	7	No	No	No	No	No	No	
Н	1	Yes	Yes	Yes	Yes	No	Yes	
Н	2	Yes	Yes	Yes	Yes	Yes	Yes	
Н	3	Yes	No	No	No	No	Yes	
Н	4	Yes	Yes	Yes	Yes	Yes	Yes	
Н	5	Yes	Yes	Yes	Yes	Yes	Yes	
Н	6	Yes	Yes	Yes	Yes	Yes	Yes	
Н	7	No	No	No	No	No	No	
Н	8	No	No	Yes	No	No	Yes	
Н	9	Yes	No	No	No	No	Yes	

⁵ Note: Transect letter designations were intended to be alphabetically sequential; however, the sequence skips AA through AZ after Transect Z and jumps to Transect BA. No transect data are missing.



Transect ⁵	Plot	Wetland Parameter			Determinations		
		Vegetation	Hydrology	Soils	Waters of U.S.	Wetland	CDFG
Н	10	No	No	No	No	No	No
I	1	No	No	No	No	No	No
I	2	No	No	No	No	No	No
I	3	Yes	Yes	Yes	Yes	Yes	Yes
I	4	Yes	Yes	Yes	Yes	Yes	Yes
I	5	Yes	Yes	Yes	Yes	Yes	Yes
I	6	Yes	Yes	Yes	Yes	Yes	Yes
I	7	Yes	No	No	No	No	Yes
I	8	Yes	No	No	No	No	Yes
I	9	Yes	Yes	Yes	Yes	Yes	Yes
I	10	Yes	No	No	No	No	Yes
I	11	No	No	No	No	No	No
J	1	No	No	No	No	No	No
							
<u>J</u>	2	No	No	No	No	No	No
J	3	Yes	No	No	No	No	Yes
J	4	Yes	Yes	Yes	Yes	Yes	Yes
J	5	Yes	Yes	Yes	Yes	Yes	Yes
J	6	Yes	Yes	Yes	Yes	Yes	Yes
J	7	Yes	Yes	Yes	Yes	Yes	Yes
J	8	Yes	Yes	No	Yes	No	Yes
J	9	Yes	Yes	No	Yes	No	Yes
J	10	Yes	No	No	No	No	Yes
K	1	No	No	No	No	No	No
K	2	No	No	No	No	No	No
K	3	Yes	Yes	Yes	Yes	Yes	Yes
K	4	Yes	Yes	Yes	Yes	Yes	Yes
K	5	Yes	Yes	Yes	Yes	Yes	Yes
K	6	Yes	Yes	No	Yes	No	Yes
K	7	No	No	No	No	No	No
K	8	No	No	No	No	No	No
L	1	No	No	No	No	No	No
L	2	Yes	No	No	No	No	Yes
L	3	No	No	No	No	No	No
L	4	No	No	No	No	No	No
L	5	Yes	Yes	Yes	Yes	Yes	Yes
L		No					************************************
	6		No	No	No	No	No
M		No	No	No	No	No	No
M	2	Yes	Yes	Yes	Yes	Yes	Yes
M	3	Yes	Yes	Yes	Yes	Yes	Yes
M	4	Yes	No	No	No	No	Yes
M	5	No	No	No	No	No	No
N	1	No	No	No	No	No	No
N	2	No	No	No	No	No	No
N	3	No	Yes	Yes	Yes	No	Yes
N	4	No	No	No	No	No	No
N	5	No	No	No	No	No	No
O	1	No	No	No	No	No	No
О	2	Yes	Yes	Yes	Yes	Yes	Yes
О	3	No	No	No	No	No	No
0	4	Yes	Yes	Yes	Yes	Yes	Yes
0	5	Yes	No	No	No	No	Yes
P	1	No	No	No	No	No	No
P	2	Yes	Yes	Yes	Yes	Yes	Yes
P		No	Yes	Yes	Yes	No	Yes
P	3 4	Yes	No	No	No	No	Yes
1	+	1 55	INU	INU	INU	INU	1 68



Vegetation Hydrology Soils Waters of U.S. Q 1 No No No Q 2 Yes Yes No Yes Q 3 Yes Yes Yes Yes Q 4 No Yes Yes Yes R 1 No No Yes No R 2 No Yes Yes Yes R 3 No No Yes No R 4 No No Yes No R 5 No No No No R 6 No No No No	Determinations Wetland No No No No No No No No No No No Yes Yes Yes No	CDFG No Yes
Q 1 No No No No Q 2 Yes Yes Yes Yes Q 3 Yes Yes Yes Yes Q 4 No Yes Yes Yes R 1 No No Yes No R 2 No Yes Yes Yes R 3 No No Yes No R 4 No No Yes No R 4 No No No No R 5 No No No No R 6 No No No	No No No No No No No No	No Yes Yes Yes Yes Yes Yes No No Yes
Q 2 Yes Yes No Yes Q 3 Yes Yes Yes Yes Q 4 No Yes Yes Yes R 1 No No Yes No R 2 No Yes Yes Yes R 3 No No Yes No R 4 No No Yes No R 5 No No No No R 6 No No No	Yes	Yes
Q 3 Yes Yes Yes Yes Q 4 No Yes Yes Yes R 1 No No Yes No R 2 No Yes Yes Yes R 3 No No Yes No R 4 No No Yes No R 5 No No No No R 6 No No No No R 6 No No No No S 1 Yes Yes Yes S 2 Yes Yes Yes T 1 No Yes No Yes	Yes	Yes
Q 4 No Yes Yes Yes R 1 No No Yes No R 2 No Yes Yes Yes R 3 No No Yes No R 4 No No Yes No R 5 No No No No No R 6 No No No No No S 1 Yes Yes Yes Yes S 2 Yes Yes Yes Yes T 1 No Yes No Yes	No No No No No No No No	Yes Yes Yes Yes Yes No No Yes
R 1 No No Yes No R 2 No Yes Yes Yes R 3 No No Yes No R 4 No No Yes No R 5 No No No No No R 6 No No No No No No S 1 Yes Yes Yes Yes Yes S 2 Yes Yes Yes Yes T 1 No Yes No Yes	No No No No No No Yes Yes Yes No	Yes Yes Yes Yes No No Yes
R 2 No Yes Yes Yes R 3 No No Yes No R 4 No No Yes No R 5 No No No No R 6 No No No No S 1 Yes Yes Yes Yes S 2 Yes Yes Yes Yes S 3 Yes Yes Yes Yes T 1 No Yes No Yes	No No No No No Yes Yes Yes No	Yes Yes Yes No No Yes
R 3 No No Yes No R 4 No No No Yes No R 5 No No No No No R 6 No No No No No S 1 Yes Yes Yes Yes S 2 Yes Yes Yes Yes S 3 Yes Yes Yes Yes T 1 No Yes No Yes	No No No No Yes Yes Yes No	Yes Yes No No Yes
R 4 No No Yes No R 5 No No No No R 6 No No No No S 1 Yes Yes Yes Yes S 2 Yes Yes Yes Yes S 3 Yes Yes Yes Yes T 1 No Yes No Yes	No No No Yes Yes Yes No No	Yes No No Yes
R 5 No No No No R 6 No No No No S 1 Yes Yes Yes Yes S 2 Yes Yes Yes Yes S 3 Yes Yes Yes Yes T 1 No Yes No Yes	No No Yes Yes Yes No	No No Yes
R 6 No No No No S 1 Yes Yes Yes Yes S 2 Yes Yes Yes Yes S 3 Yes Yes Yes Yes T 1 No Yes No Yes	No Yes Yes Yes No	No Yes
S 1 Yes Yes Yes Yes S 2 Yes Yes Yes Yes S 3 Yes Yes Yes Yes T 1 No Yes No Yes	Yes Yes Yes No	Yes
S 2 Yes Yes Yes S 3 Yes Yes Yes T 1 No Yes No Yes	Yes Yes No	
S 3 Yes Yes Yes Yes T 1 No Yes No Yes	Yes No	
T 1 No Yes No Yes	No	Yes
		Yes
	3.7	Yes
T 2 Yes Yes No Yes	Yes	Yes
T 3 No Yes Yes Yes	No	Yes
U 1 No Yes No Yes	No	Yes
U 2 No Yes No Yes	No	Yes
U 3 No Yes No Yes	No	Yes
U 4 No No No No	No	No
V 1 No No Yes No	No	Yes
V 2 No Yes No Yes	No	Yes
V 3 No No Yes No	No	Yes
W 1 No Yes Yes Yes	No	Yes
W 2 Yes Yes Yes Yes	Yes	Yes
W 3 Yes Yes Yes Yes	Yes	Yes
W 4 No No Yes No	No	Yes
X 1 No No Yes No	No	Yes
X 2 Yes Yes Yes Yes	Yes	Yes
X 3 No No No No	No	No
Y 1 No No Yes No	No	Yes
Y 2 No Yes No Yes	No	Yes
Y 3 No No No No	No	No
Z 1 No Yes No Yes	No	Yes
Z 2 No Yes No Yes	No	Yes
Z 3 No Yes No Yes	No	Yes
BA 1 No No Yes No	No	Yes
BA 2 No Yes Yes Yes	No	Yes
BA 3 No No Yes No	No	Yes
BB 1 No Yes No Yes	No	Yes
BB 2 Yes Yes Yes Yes	Yes	Yes
	Yes	Yes
	No	Yes
BC 1 No No No No	No	No
BC 2 Yes Yes Yes Yes	Yes	Yes
BC 3 Yes Yes Yes Yes	Yes	Yes
BD 1 No No No No	No	No
BD 2 Yes Yes Yes Yes	Yes	Yes
BD 3 Yes Yes Yes Yes	Yes	Yes
BD 4 Yes Yes Yes Yes	Yes	Yes
BE 1 No Yes No Yes	No	Yes
BE 2 Yes Yes Yes Yes	Yes	Yes
BE 3 No Yes No Yes	No	Yes
BF 1 No No No No	No	No
BF 2 Yes Yes No Yes	No	Yes



Transect ⁵	Plot	Wet	tland Parameter		Determinations			
		Vegetation	Hydrology	Soils	Waters of U.S.	Wetland	CDFG	
BF	3	Yes	Yes	No	Yes	No	Yes	
BG	1	No	No	No	No	No	No	
BG	2	Yes	Yes	No	Yes	No	Yes	
BG	3	No	Yes	No	Yes	No	Yes	
BG	4	No	No	No	No	No	No	
BH	1	Yes	Yes	Yes	Yes	Yes	Yes	
BH	2	Yes	Yes	Yes	Yes	Yes	Yes	
BH	3	No	Yes	Yes	Yes	No	Yes	
BI	1	No	Yes	Yes	Yes	No	Yes	
BI		Yes	Yes	Yes	Yes	Yes	Yes	
BI	2	Yes	Yes	Yes	Yes	Yes		
	3			+		-	Yes	
BI	4	No	No	Yes	No	No	Yes	
BJ	1	No	No	No	No	No	No	
BJ	2	Yes	Yes	Yes	Yes	Yes	Yes	
BJ	3	No	Yes	Yes	Yes	No	Yes	
BK	1	No	Yes	Yes	Yes	No	Yes	
BK	2	No	Yes	No	Yes	No	Yes	
BK	3	No	Yes	No	Yes	No	Yes	
BL	1	No	Yes	No	Yes	No	Yes	
BL	2	Yes	Yes	Yes	Yes	Yes	Yes	
BL	3	No	Yes	No	Yes	No	Yes	
BM	1	Yes	Yes	No	Yes	No	Yes	
BM	2	Yes	Yes	Yes	Yes	Yes	Yes	
BM	3	No	Yes	No	Yes	No	Yes	
BN	1	No	Yes	No	Yes	No	Yes	
BN	2	No	Yes	No	Yes	No	Yes	
BN	3	No	Yes	No	Yes	No	Yes	
BO	1	No	No	No	No	No	No	
BO	2	No	Yes	No	Yes	No	Yes	
BO	3	No	Yes	No	Yes	No	Yes	
ВО		No		 	No	 		
	4		No	No		No	No	
BP	1	No	Yes	No	Yes	No	Yes	
BP	2	No	Yes	No	Yes	No	Yes	
BP	3	No	Yes	No	Yes	No	Yes	
BQ	1	No	No	No	No	No	No	
BQ	2	No	Yes	No	Yes	No	Yes	
BQ	3	No	Yes	No	Yes	No	Yes	
BR	1	No	No	No	No	No	No	
BR	2	Yes	Yes	Yes	Yes	Yes	Yes	
BR	3	Yes	Yes	No	Yes	No	Yes	
BR	4	No	No	No	No	No	No	
BS	1	No	No	No	No	No	No	
BS	2	Yes	Yes	No	Yes	No	Yes	
BS	3	Yes	Yes	Yes	Yes	Yes	Yes	
BS	4	Yes	Yes	Yes	Yes	Yes	Yes	
BS	5	Yes	No	No	No	No	Yes	
BS	6	Yes	No	No	No	No	Yes	
BS	7	Yes	No	Yes	No	No	Yes	
BS	8	No	No	Yes	No	No	Yes	
BS	9	No	No	No	No	No	No	
BT	1	No	No	No	No	No	No	
BT	2	Yes	Yes	Yes	Yes	Yes	Yes	
BT	3	Yes	No	Yes	No	No	Yes	
	4			-		 	`····	
BT		No No	No No	No Vas	No No	No No	No Vac	
BT	5	No	No	Yes	No	No	Yes	



Transect ⁵	Plot	We	tland Parameter		Determinations		
		Vegetation	Hydrology	Soils	Waters of U.S.	Wetland	CDFG
BT	6	No	No	Yes	No	No	Yes
BU	1	No	No	No	No	No	No
BU	2	No	Yes	No	Yes	No	Yes
BU	3	No	Yes	No	Yes	No	Yes
BU	4	No	No	Yes	No	No	Yes
BV	1	No	No	No	No	No	No
BV	2	No	No	No	No	No	No
BV	3	No	Yes	Yes	Yes	No	Yes
BV	4	No	No	No	No	No	No
BW	1	No	No	No	No	No	No
BW	2	No	Yes	No	Yes	No	Yes
BW	3	No	No	Yes	No	No	Yes
BW	4	No	No	No	No	No	No
BX	1	No	No	No	No	No	No
BZ	1	No	No	No	No	No	No
BZ	2	Yes	Yes	Yes	Yes	Yes	Yes
BZ	3	Yes	Yes	Yes	Yes	Yes	Yes
BZ	4	No	No	No	No	No	No
CA	1	Yes	No	No	No	No	Yes
СВ	1	No	No	No	No	No	No
СВ	2	No	No	No	No	No	No
СВ	3	No	No	No	No	No	No
CB	4	No	No	No	No	No	No
CC	1	No	No	No	No	No	No
CC	2	No	Yes	No	Yes	No	Yes
CC	3	No	No	No	No	No	No
CC	4	No	No	No	No	No	No
CD	1	No	No	No	No	No	No
CD	2	No	Yes	No	Yes	No	Yes
CD	3	No	No	No	No	No	No
CD	4	No	No	No	No	No	No
CD	5	No	No	No	No	No	No

The total area of Corps jurisdictional waters of the U.S. (excluding jurisdictional wetlands) at the Lyons Canyon Ranch project site is approximately 7.89 acres. Figure 4 shows the 123 plots (out of the 234 plots surveyed onsite) determined to be Corps jurisdictional waters of the U.S., including wetlands.

Corps Jurisdictional Wetlands

Table 3 (above) shows that of the 234 plots surveyed, 123 plots (53%) satisfy criteria as Corps jurisdictional waters of the U.S., *including wetlands*. Therefore, of those 123 plots determined to be jurisdictional waters of the U.S., 62 plots satisfy criteria for *Corps jurisdictional wetlands*, pursuant to Section 404 of the Clean Water Act. These 62 plots determined to be wetlands make up 26% of the total 234 plots surveyed, and make up 50% of the 123 plots determined to be waters of the U.S. Figure 4 illustrates the Corps jurisdictional waters and wetlands area, and indicates the 62 plots that satisfy criteria as Corps jurisdictional wetlands. These 62 plots have positive indicators for all three wetland criteria: areas dominated by hydrophytic vegetation, showing positive indicators of wetland hydrology, and exhibiting evidence of hydric soil conditions. The total area of Corps jurisdictional wetlands, as supported by the findings at those 62 wetland delineation plots, is approximately 4.75 acres.



CDFG JURISDICTIONAL WETLANDS AND RIPARIAN HABITATS

Total area of CDFG jurisdictional wetlands and riparian habitats at the Lyons Canyon Ranch project site is approximately 15.51 acres. Of the 33,814.9 linear feet of stream channels onsite, approximately 19,343.4 linear feet lack riparian vegetation. Figure 5, Map of the CDFG Jurisdictional Riparian Habitat Area at Lyons Canyon Ranch, shows the delineated boundaries of CDFG jurisdictional wetlands and riparian habitats as determined by field surveys and observations and aerial photograph interpretation. Figure 5 includes all delineation plots used to determine CDFG jurisdiction, which are based on the plots used to determine Corps jurisdiction.

Table 3 (above) shows that in many instances at least one of the three wetland criteria were satisfied as required for wetland status under CDFG jurisdiction. These findings support the presence of the CDFG jurisdictional wetlands and riparian habitats at Lyons Canyon Ranch.

Appendix B, Wetland Delineation Maps, shows large-scale maps of the surveyed wetland delineation plots.



Figure 4. Lyons Canyon Ranch Corps Jurisdictional Waters of the U.S., Including Wetlands

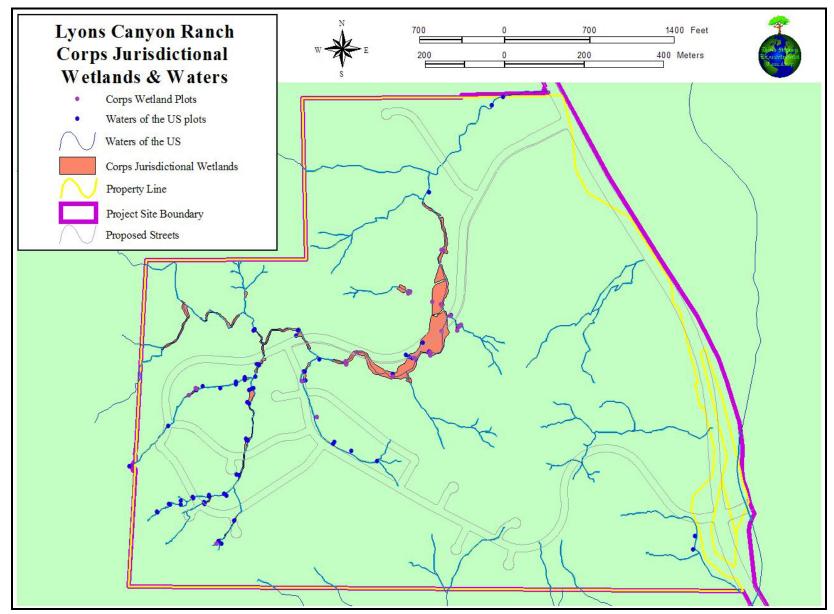
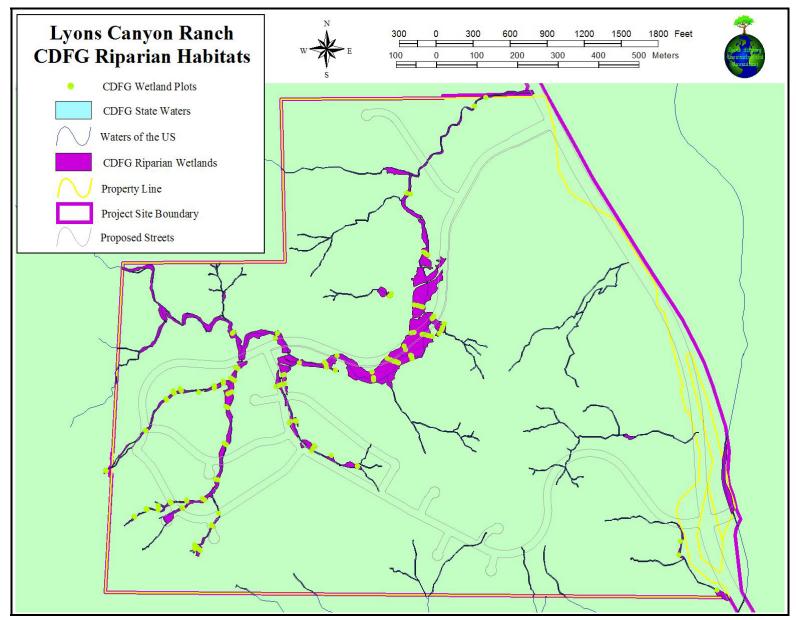




Figure 5. Map of the CDFG Jurisdictional Riparian Habitat Area at Lyons Canyon Ranch





TOTAL JURISDICTIONAL WATERS AND WETLANDS

This subsection provides a summary and total area of all Lyons Canyon Ranch jurisdictional waters and wetlands (Table 4, Summary of All Jurisdictional Waters, Wetland, and Riparian Areas at Lyons Canyon Ranch; and Figure 6, Map of All Waters, Wetland, and Riparian Areas at Lyons Canyon Ranch). Total Corps jurisdiction is estimated to be 9.10 acres, including 34,939.8 linear feet of watercourses. Corps jurisdictional wetlands onsite total approximately 4.75 acres using the three wetland criteria method. CDFG area was determined by identifying areas and plots that had either riparian/wetland vegetation or well-defined watercourses (ephemeral included). CDFG jurisdictional area is estimated at 15.51 acres onsite and includes all areas under Corps jurisdiction. Approximately 12.44 acres of riparian wetland habitat exists onsite.

Table 4. Summary of All Jurisdictional Waters, Wetland, and Riparian Areas at Lyons Canyon Ranch

Agency/Status	Linear Feet	Acres
Corps Jurisdictional Waters of the U.S., excluding wetlands	28,723.8	4.35
Corps Jurisdictional Wetlands	6,216.0	4.75
Total Corps Jurisdiction (Waters and Wetlands)	34,939.8	9.10
CDFG Riparian Habitats	14,474.5	12.44 ⁶
CDFG stream courses (without riparian vegetation)	19,343.4	3.07
Total CDFG Jurisdictional Area	33,814.9	15.51

As mentioned under Site Conditions in Section II, past activities by others (not associated with the proposed development) within the wetlands and drainages onsite have resulted in fill or habitat degradation. DMEC attempted to identify many of these sites, which are shown on Figures B1 through B10 (as Appendix B), the wetland delineation maps of the project site. Road culvert crossings are included. The firefighters working the Simi Wildfire also caused fill at a number of locations throughout the project site, primarily the result of bulldozer work to remove riparian vegetation and fill drainages apparently to allow vehicle access easier. Below are some photographs of such conditions onsite within jurisdictional areas of the project site.

No calculations of total area previously impacted has been attempted; however, the total area is likely less than 1% of the Corps jurisdictional area but likely significantly higher for habitats under CDFG jurisdiction.

⁶ The area of riparian habitat was calculated from the delineation of habitat by the field surveys and aerial photograph interpretation of pre-burned vegetation.





Dozer work next to/and upstream of a The Old Road culvert (19Dec2003).



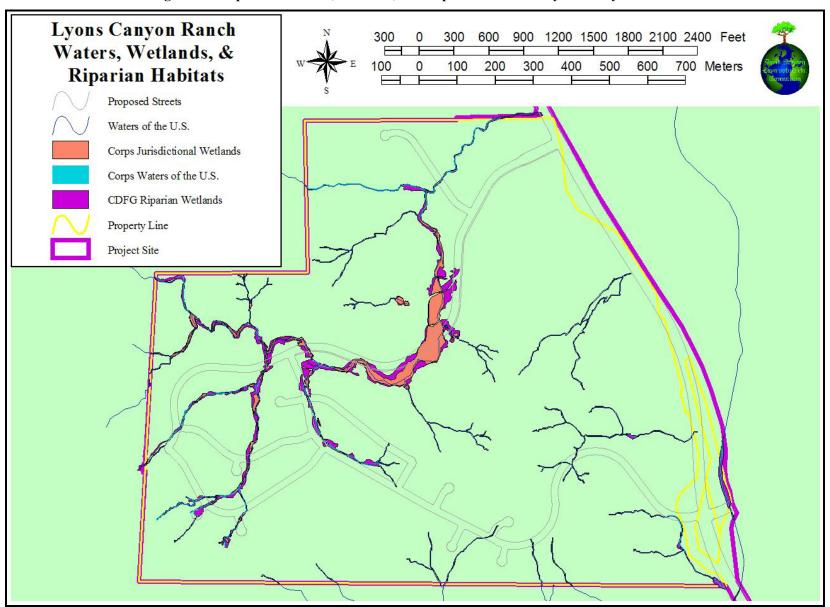
Sandbag bank stabilization and an old culvert crossing on Lyon Canyon Creek (23Feb2004).



Left: Bulldozer marks in canyon bottom where Mulefat Scrub once dominated (23Feb2004). Right: A tributary creek filled by bulldozer activities presumably during firefighting events of October 2003 (19Dec2003).



Figure 6. Map of All Waters, Wetland, and Riparian Areas at Lyons Canyon Ranch





SECTION VI. ACKNOWLEDGEMENTS

This delineation of jurisdictional waters and riparian habitats report was written by David Magney (project manager) and Cher Batchelor. Mr. Magney and Kenneth Niessen prepared the GIS database and graphics for this report. Mr. Magney calculated the area for all jurisdictional areas (waters and wetlands). Mr. Magney, Ms. Batchelor, Mr. Niessen, and Daniel Brenner conducted the wetland delineation onsite.

Jasch Janowicz, of Daly Owens Group, provided assistance with various components of the project objectives and activities. Diamond West Engineering provided project boundaries and project site development graphics components. This delineation was reviewed and verified by Ms. Lisa Mangione of the U.S. Army Corps of Engineers, Regulatory Branch, Los Angeles District, Ventura Field Office.

SECTION VII. CITATIONS

PRINTED REFERENCES

- California Department of Fish and Game (CDFG). 1992. A Field Guide to Lake and Streambed Alteration Agreements, Sections 1600-1607, California Fish and Game Code. (Administrative Report 92-1.) January 1992. Sacramento, California.
- Cowardin, L.M., V. Carter, F.C. Golet, and E.T. LaRoe. 1979. *Classification of Wetlands and Deepwater Habitats of the United States*. (FWS/OBS-79/31.) U.S. Fish and Wildlife Service. Washington, DC.
- Davis, F.W., P.A. Stine, D.M. Stoms, M.I. Borchert, and A.D. Hollander. 1995. Gap Analysis of the Actual Vegetation of California: 1. The Southwestern Region. *Madroño* 42(1):40-78.
- Edwards, R.D., D.F. Rabey, and R.W. Kover. 1970. *Soil Survey of the Ventura Area, California*. U.S. Department of Agriculture, Soil Conservation Service, Washington D.C., in cooperation with the University of California Agricultural Experiment Station, Davis, California.
- Environmental Laboratory. 1987. Corps of Engineers Wetlands Delineation Manual. (Technical Report Y-87-1.) U.S. Army Engineer Waterways Experiment Station. Vicksburg, Mississippi.
- Lollock, D. 1987. *The Status of Wetland Habitat and its Protection, Enhancement, and Expansion*. Presented before the Fish and Game Commission on March 9, 1987 by Glenn Rollins. California Department of Fish and Game. Sacramento, California.
- National Resource Conservation District. 1992. Field Office Official List of Hydric Soil Map Units for San Luis Obispo County, California, Coastal Region.
- Reed, P.B., Jr. 1988. *National List of Plant Species That Occur in Wetlands: California (Region 0)*. (Biological Report 88[26.10].) U.S. Fish and Wildlife Service. Washington, DC.
- Sawyer, J.O. and T. Keeler-Wolf. 1995. *A Manual of California Vegetation*. California Native Plant Society. Sacramento California.
- Woodruff, G.A., W.J. McCoy, and W.B. Sheldon. 1970. *Soil Survey Antelope Valley Area California*. U.S. Department of Agriculture, Soil Conservation Service, Washington D.C., in cooperation with the University of California Agricultural Experiment Station, Davis, California.



APPENDICES

APPENDIX A. LYONS CANYON RANCH ROUTINE WETLAND DETERMINATION FIELD DATA FORMS

APPENDIX B. WETLAND DELINEATION MAPS

APPENDIX C.
CORPS WETLAND DELINEATION MANUAL
DATA FORM 3 FOR ATYPICAL SITUATIONS

Delineation of Jurisdictional Waters and Riparian Habitats for Lyons Canyon Ranch Project No. 03-0211 June 2004



APPENDIX A.

LYONS CANYON RANCH ROUTINE WETLAND DETERMINATION FIELD DATA FORMS⁷

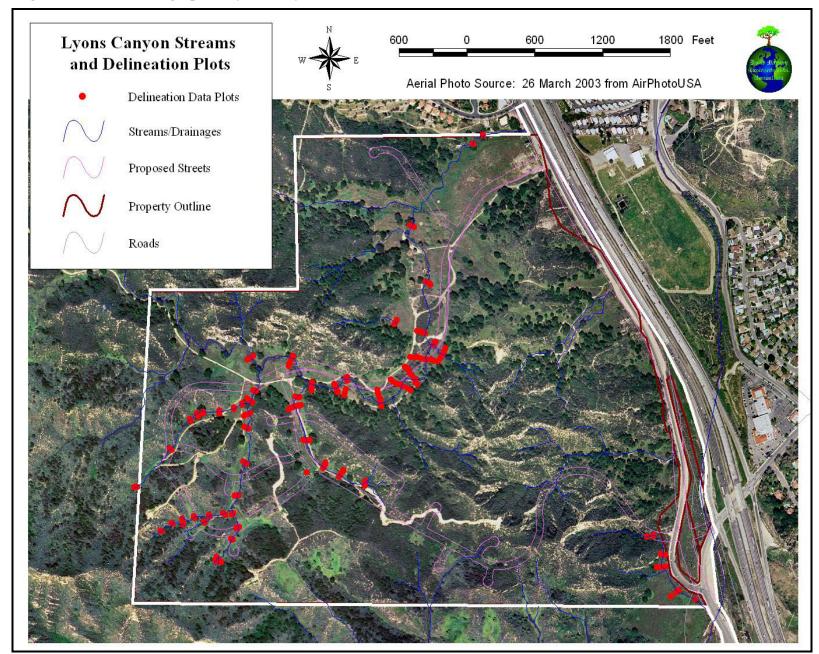
 $^{^{7}}$ Transect letter designations were intended to be alphabetically sequential; however, the sequence skips AA through AZ after Transect Z and jumps to Transect BA. No transect data are missing.



APPENDIX B.

WETLAND DELINEATION MAPS

Figure B1. Aerial Photograph of Lyons Canyon Ranch Prior to the Simi Wildfire with the Wetland Delineation Plot Locations



800 1000 1200 1400 1600 1800 2000 2200 Feet 50 100 150 200 250 300 350 400 450 500 550 600 Meters **Lyons Canyon Wetland Delineation** Aerial Photo Source: 26 March 2003 from AirPhotoUSA Corps Wetlands Corps Wetland Plots CDFG State Waters Waters of the US plots Corps Waters of the U.S. CDFG Wetland Plots CDFG Riparian Wetlands **Delineation Plots** Waters of the US Man-made Fill Activities Property Line Bulldozer Xings/Fill Proposed Streets Culvert Xings Project Site

Figure B2. Map of Lyons Canyon Ranch Wetland Delineation, Entire Site

Lyons Canyon Wetland Delineation 120 Meters Aerial Photo Source: 26 March 2003 from AirPhotoUSA Corps Wetlands Corps Wetland Plots CDFG State Waters Waters of the US plots Corps Waters of the U.S. CDFG Wetland Plots CDFG Riparian Wetlands Delineation Plots Waters of the US X Man-made Fill Activities Property Line Bulldozer Xings/Fill Proposed Streets Culvert Xings Project Site

Figure B3. Map of Lyons Canyon Ranch Wetland Delineation, Transects A through C

300 Feet **Lyons Canyon Wetland Delineation** 80 Meters Aerial Photo Source: 26 March 2003 from AirPhotoUSA Corps Wetlands Corps Wetland Plots CDFG State Waters Waters of the US plots Corps Waters of the U.S. CDFG Wetland Plots CDFG Riparian Wetlands **Delineation Plots** Waters of the US Man-made Fill Activities Property Line Bulldozer Xings/Fill Proposed Streets Culvert Xings Project Site BZ3 BZ4

Figure B4. Map of Lyons Canyon Ranch Wetland Delineation, Transects D through F and BZ

300 Feet **Lyons Canyon Wetland Delineation** 80 Meters Aerial Photo Source: 26 March 2003 from AirPhotoUSA Corps Wetlands Corps Wetland Plots CDFG State Waters Waters of the US plots Corps Waters of the U.S. CDFG Wetland Plots CDFG Riparian Wetlands **Delineation Plots** Waters of the US Man-made Fill Activities Property Line Bulldozer Xings/Fill Proposed Streets Culvert Xings Project Site

Figure B5. Map of Lyons Canyon Ranch Wetland Delineation, Transects E through N

300 Feet 80 Meters **Lyons Canyon Wetland Delineation** Aerial Photo Source: 26 March 2003 from AirPhotoUSA Corps Wetlands Corps Wetland Plots CDFG State Waters Waters of the US plots Corps Waters of the U.S. CDFG Wetland Plots CDFG Riparian Wetlands **Delineation Plots** Waters of the US Man-made Fill Activities Property Line Bulldozer Xings/Fill Proposed Streets Culvert Xings Project Site

Figure B6. Map of Lyons Canyon Ranch Wetland Delineation, Transects N through Q

300 Feet 80 Meters **Lyons Canyon Wetland Delineation** Aerial Photo Source: 26 March 2003 from AirPhotoUSA Corps Wetlands Corps Wetland Plots CDFG State Waters Waters of the US plots Corps Waters of the U.S. CDFG Wetland Plots CDFG Riparian Wetlands **Delineation Plots** Waters of the US Man-made Fill Activities Property Line Bulldozer Xings/Fill Proposed Streets Culvert Xings Project Site

Figure B7. Map of Lyons Canyon Ranch Wetland Delineation, Transects R through BE

300 Feet **Lyons Canyon Wetland Delineation** 80 Meters Aerial Photo Source: 26 March 2003 from AirPhotoUSA Corps Wetlands Corps Wetland Plots CDFG State Waters Waters of the US plots Corps Waters of the U.S. CDFG Wetland Plots CDFG Riparian Wetlands **Delineation Plots** Waters of the US Man-made Fill Activities Property Line Bulldozer Xings/Fill Proposed Streets Culvert Xings Project Site BH2 BH1

Figure B8. Map of Lyons Canyon Ranch Wetland Delineation, Transects BE through BQ

300 Feet **Lyons Canyon Wetland Delineation** 80 Meters Aerial Photo Source: 26 March 2003 from AirPhotoUSA Corps Wetlands Corps Wetland Plots CDFG State Waters Waters of the US plots Corps Waters of the U.S. CDFG Wetland Plots CDFG Riparian Wetlands Delineation Plots Waters of the US Man-made Fill Activities Property Line Bulldozer Xings/Fill Proposed Streets Culvert Xings Project Site

Figure B9. Map of Lyons Canyon Ranch Wetland Delineation, Transects BR through BX

300 Feet **Lyons Canyon Wetland Delineation** 80 Meters Aerial Photo Source: 26 March 2003 from AirPhotoUSA Corps Wetlands Corps Wetland Plots CDFG State Waters Waters of the US plots Corps Waters of the U.S. CDFG Wetland Plots CDFG Riparian Wetlands **Delineation Plots** Waters of the US Man-made Fill Activities Property Line Bulldozer Xings/Fill Proposed Streets Culvert Xings Project Site

Figure B10. Map of Lyons Canyon Ranch Wetland Delineation, East Drainage (no transects or plots)

300 Feet **Lyons Canyon Wetland Delineation** 80 Meters Aerial Photo Source: 26 March 2003 from AirPhotoUSA Corps Wetlands Corps Wetland Plots CDFG State Waters Waters of the US plots Corps Waters of the U.S. CDFG Wetland Plots CDFG Riparian Wetlands **Delineation Plots** Waters of the US Man-made Fill Activities Property Line Bulldozer Xings/Fill Proposed Streets Culvert Xings Project Site

Figure B11. Map of Lyons Canyon Ranch Wetland Delineation, Transects CA through CF



APPENDIX C.

CORPS WETLAND DELINEATION MANUAL DATA FORM 3 FOR ATYPICAL SITUATIONS



Corps Wetland Delineation Manual Data Form 3 - Atypical Situations

Applicant Name: Western Pacific Housing/Paramount Pictures
Application Number:
Project Name: Lyons Canyon Ranch
Characterized By: David Magney Environmental Consulting: David Magney, Cher Batchelor, and Kenneth Niesser
Location: Newhall/Santa Clarita, Los Angeles County, California
Date(s):

Transects	Survey Date
A through E	10 December 2003
F through H	17 December 2003
I through P	19 December 2003
Q through U	21 January 2004
V through BG	23 January 2004
BH through BS	30 January 2004
BT through CD	23 February 2004
Verification	20 May 2004

A. VEGETATION

- 1. **Type of Alterations:** Entire project site burned by the "Simi Wildfire" (October 2003); and human activities within the wetlands and drainages onsite have resulted in fill or habitat degradation.
- 2. Effect on Vegetation: Vegetation is the only parameter affected by the fire. All vegetation is burned and/or unidentifiable. All herbaceous species are completely burned off. Several new herb and grass seedlings are sprouting onsite, but most were unidentifiable during the time of the wetland delineation. All shrubs were burned to stumps; however, some species were resprouting and identifiable. Most burned trees retained much of their foliage and were identifiable. Since all vegetation was burned, and most of that burned vegetation is unidentifiable, positive indicators of hydrophytic vegetation could not be determined due to effects of the recent natural event (wildfire). If normal application of the wetland determination methods were applied for this project site, it would lead to the conclusion that many areas of the property are not a wetland because positive wetland indicators for at least the vegetation parameter is absent. Vegetation was also affected by human (grading/clearing) activities in some portions of the project site. The fire affected the area's vegetation significantly more than any human activities; however, in several areas the plant species were cut off at the base from heavy equipment.
- 3. **Previous Vegetation:** See the attached documents for (1) an aerial view of the pre-disturbance and pre-fire vegetation inhabiting the Lyons Canyon Ranch (Figure 2, Aerial Photograph of Lyons Canyon Ranch Prior to Wildfire); and (2) a description of the pre-disturbance vegetation inhabiting the Lyons Canyon Ranch wetland delineation plots that are in question (Table C1, Summary of Atypical Situation Hydrophytic Vegetation Determinations for Plots Surveyed at Lyons Canyon Ranch).

4.	Hydrophytic Vegetation? Yes No
	(See Table C1 for the Atypical Situation vegetation determinations for the 234 wetland delineation
	plots surveyed at Lyons Canyon Ranch.)



B. SOILS

- 1. **Type of Alteration:** <u>Human activities within the wetlands and drainages onsite have resulted in fill or habitat degradation.</u>
- 2. Effect on Soils: Several soil pits showed evidence of fill material recently deposited; however, only two plots' soil determinations were changed based on the Atypical Situation analysis, BS4 and BT2. BS4 soil was not determinable due to the recent fill activities and since hydrophytic vegetation and indicators of hydrology were determined at Plot BS4, hydric soils were also determined to be present as well. BT2 soil was a confirmed map type; however, due to grading activities, this soil was filled in over recent fluvial deposits. Since fluvial deposits were evident and because hydrophytic vegetation and indicators of hydrology were already present, plot BT2 was determined to have hydric soils as well.
- 3. **Previous Soils:** The mapped soil for both BS4 and BT2 is Yolo Loam, 2 to 9 percent slopes. This soil was not confirmed at BS4, but was confirmed at BT2. BT2 also showed evidence of recently deposited fluvial materials recently filled over by the mapped soil unit.
- 4. **Hydric Soils?** Both plots (BS4 and BT2) were determined to have hydric soils based on the Atypical Situation analysis.

C. HYDROLOGY

- 1. **Type of Alteration:** Wildfire (Simi Wildfire) and human activities.
- 2. **Effect on Hydrology:** Fire and grading activities had no imminent effect on hydrology at the project site.
- 3. Previous Hydrology: N/A
- 4. Hydrology Present? N/A



Table C1. Summary of Atypical Situation Hydrophytic Vegetation Determinations for Plots Surveyed at Lyons Canyon Ranch

Transect ⁸	Plot	Veg. Determination Based on Plot Survey Data	Vegetation Existing Onsite Prior to Fire & Human Disturbances	Atypical Situation Veg. Determination Based on Pre-Fire Vegetation
A	1	No	Does not apply	Not an Atypical Situation
A	2	No	Does not apply	Not an Atypical Situation
В	1	No	-	Confirmed
В	2	No	-	Confirmed
В	3	No	-	Confirmed
С	1	Yes	-	Confirmed
С	2	No	-	Confirmed
С	3	No	-	Confirmed
D	1	Yes	-	Confirmed
D	2	Yes	-	Confirmed
D	3	Yes	-	Confirmed
D	4	Yes	-	Confirmed
Е	1	Yes	-	Confirmed
Е	2	Yes	-	Confirmed
Е	3	Yes	-	Confirmed
Е	4	Yes	-	Confirmed
F	1	Yes	-	Confirmed
F	2	Yes	-	Confirmed
F	3	No	-	Confirmed
F	4	Yes	-	Confirmed
F	5	No	-	Confirmed
G	1	No	-	Confirmed
G	2	Yes	-	Confirmed
G	3	No	Mulefat-Blue Elderberry Riparian Scrub	Yes
G	4	Yes	-	Confirmed
G	5	No	Mulefat-Blue Elderberry Riparian Scrub	Yes
G	6	No	Mulefat-Blue Elderberry Riparian Scrub	Yes
G	7	No	-	Confirmed
Н	1	No	Mulefat-Blue Elderberry Riparian Scrub	Yes
Н	2	Yes	-	Confirmed
Н	3	Yes	-	Confirmed
Н	4	No	Mulefat-Blue Elderberry Riparian Scrub	Yes
Н	5	Yes	-	Confirmed
Н	6	No	Mulefat-Blue Elderberry Riparian Scrub	Yes
Н	7	No	-	Confirmed
Н	8	No	-	Confirmed
Н	9	Yes	-	Confirmed
Н	10	No	-	Confirmed

_

⁸ Transect letter designations were intended to be alphabetically sequential; however, the sequence skips AA through AZ after Transect Z and jumps to Transect BA. No transect data are missing.



Transect ⁸	Plot	Veg. Determination Based on Plot Survey Data	Vegetation Existing Onsite Prior to Fire & Human Disturbances	Atypical Situation Veg. Determination Based on Pre-Fire Vegetation
Ι	1	No	-	Confirmed
I	2	No	-	Confirmed
I	3	Yes	-	Confirmed
I	4	Yes	-	Confirmed
I	5	No	Mulefat-Blue Elderberry Riparian Scrub	Yes
I	6	No	Arroyo Willow Riparian Woodland with Mulefat-Blue Elderberry Riparian Scrub	Yes
I	7	No	Mulefat-Blue Elderberry Riparian Scrub	Yes
I	8	Yes	-	Confirmed
I	9	Yes	-	Confirmed
I	10	No	Mulefat-Blue Elderberry Riparian Scrub	Yes
I	11	No	-	Confirmed
J	1	No	-	Confirmed
J	2	No	-	Confirmed
J	3	Yes	-	Confirmed
J	4	Yes	-	Confirmed
J	5	Yes	-	Confirmed
J	6	Yes	-	Confirmed
J	7	Yes	-	Confirmed
J	8	Yes	-	Confirmed
J	9	Yes	-	Confirmed
J	10	No	Mulefat Riparian Scrub	Yes
K	1	No	-	Confirmed
K	2	No	-	Confirmed
K	3	Yes	-	Confirmed
K	4	No	Mulefat-Blue Elderberry Riparian Scrub	Yes
K	5	No	Mulefat-Blue Elderberry Riparian Scrub	Yes
K	6	Yes	-	Confirmed
K	7	No	-	Confirmed
K	8	No	-	Confirmed
L	1	No	-	Confirmed
L	2	Yes	-	Confirmed
L	3	No	-	Confirmed
L	4	No	-	Confirmed
L	5	Yes	-	Confirmed
L	6	No	-	Confirmed
M	1	No	-	Confirmed
M	2	Yes	-	Confirmed
M	3	Yes	-	Confirmed
M	4	Yes	-	Confirmed
M	5	No	-	Confirmed
N	1	No	-	Confirmed



Transect ⁸	Plot	Veg. Determination Based on Plot Survey Data	Vegetation Existing Onsite Prior to Fire & Human Disturbances	Atypical Situation Veg. Determination Based on Pre-Fire Vegetation
N	2	No	-	Confirmed
N	3	No	-	Confirmed
N	4	No	-	Confirmed
N	5	No	-	Confirmed
О	1	No	-	Confirmed
О	2	Yes	-	Confirmed
О	3	No	-	Confirmed
О	4	No	Mulefat-Blue Elderberry Riparian Scrub	Yes
О	5	No	Mulefat-Blue Elderberry Riparian Scrub	Yes
P	1	No	-	Confirmed
P	2	No	Mulefat-Blue Elderberry Riparian Scrub	Yes
P	3	No	-	Confirmed
P	4	No	Mulefat Riparian Scrub	Yes
Q	1	No	-	Confirmed
Q	2	No	Mulefat Riparian Scrub	Yes
Q	3	No	Mulefat Riparian Scrub	Yes
Q	4	No	-	Confirmed
R	1	No	-	Confirmed
R	2	No	<u>-</u>	Confirmed
R	3	No	<u>-</u>	Confirmed
R	4	No	-	Confirmed
R	5	No	-	Confirmed
R	6	No	-	Confirmed
S	1	No	Mulefat-Blue Elderberry Riparian Scrub	Yes
S	2	No	Mulefat Riparian Scrub	Yes
S	3	No	Mulefat-Saltgrass Riparian Scrub understory to Coast Live Oak Riparian Woodland	Yes
T	1	No	-	Confirmed
T	2	No	-	Confirmed
T	3	No	Mulefat-Blue Elderberry Riparian Scrub	Yes
U	1	No	-	Confirmed
U	2	No	-	Confirmed
U	3	No	-	Confirmed
U	4	No	-	Confirmed
V	1	No	-	Confirmed
V	2	No	-	Confirmed
V	3	No	-	Confirmed
W	1	No	- Confirmed	
W	2	Yes	- Confirmed	
W	3	Yes	- Confirmed	
W	4	No	-	Confirmed
X	1	No	-	Confirmed



Transect ⁸	Plot	Veg. Determination Based on Plot Survey Data	Vegetation Existing Onsite Prior to Fire & Human Disturbances	Atypical Situation Veg. Determination Based on Pre-Fire Vegetation
X	2	Yes	-	Confirmed
X	3	No	-	Confirmed
Y	1	No	-	Confirmed
Y	2	No	-	Confirmed
Y	3	No	-	Confirmed
Z	1	No	-	Confirmed
Z	2	No	-	Confirmed
Z	3	No	-	Confirmed
BA	1	No	-	Confirmed
BA	2	No	-	Confirmed
BA	3	No	-	Confirmed
BB	1	No	-	Confirmed
BB	2	No	Saltgrass Emergent Wetland	Yes
BB	3	No	Saltgrass Emergent Wetland	Yes
BB	4	No	Saltgrass Emergent Wetland	Yes
BC	1	No	-	Confirmed
ВС	2	No	Mulefat-Saltgrass Riparian Scrub	Yes
BC	3	No	Mulefat-Saltgrass Riparian Scrub	Yes
BD	1	No	-	Confirmed
BD	2	No	Mulefat-Knotweed Riparian Scrub	Yes
BD	3	No	Mulefat-Knotweed Riparian Scrub	Yes
BD	4	No	Mulefat-Knotweed Riparian Scrub	Yes
BE	1	No	-	Confirmed
BE	2	Yes	-	Confirmed
BE	3	No	-	Confirmed
BF	1	No	-	Confirmed
BF	2	No	Mulefat-Blue Elderberry Riparian Scrub	Yes
BF	3	No	Mulefat-Saltgrass Riparian Scrub	Yes
BG	1	No	-	Confirmed
BG	2	Yes	-	Confirmed
BG	3	No	-	Confirmed
BG	4	No	-	Confirmed
ВН	1	Yes	-	Confirmed
ВН	2	No	Mulefat-Saltgrass Riparian Scrub	Yes
ВН	3	No	-	Confirmed
BI	1	No	- Confirmed	
BI	2	No	Mulefat-Saltgrass Riparian Scrub	Yes
BI	3	No	Mulefat Riparian Scrub Yes	
BI	4	No	-	Confirmed
BJ	1	No	-	Confirmed
BJ	2	Yes	- Confirmed	
BJ	3	No	-	Confirmed



Transect ⁸	Plot	Veg. Determination Based on Plot Survey Data	Vegetation Existing Onsite Prior to Fire & Human Disturbances	Atypical Situation Veg. Determination Based on Pre-Fire Vegetation
BK	1	No	-	Confirmed
BK	2	No	-	Confirmed
BK	3	No	-	Confirmed
BL	1	No	-	Confirmed
BL	2	No	Mulefat Riparian Scrub	Yes
BL	3	No	-	Confirmed
BM	1	Yes	-	Confirmed
BM	2	No	Mulefat-Blue Elderberry Riparian Scrub	Yes
BM	3	No	-	Confirmed
BN	1	No	-	Confirmed
BN	2	No	-	Confirmed
BN	3	No	-	Confirmed
ВО	1	No	-	Confirmed
ВО	2	No	-	Confirmed
ВО	3	No	-	Confirmed
ВО	4	No	-	Confirmed
BP	1	No	<u>-</u>	Confirmed
BP	2	No	<u>-</u>	Confirmed
BP	3	No	-	Confirmed
BQ	1	No	-	Confirmed
BQ	2	No	-	Confirmed
BQ	3	No	-	Confirmed
BR	1	No	-	Confirmed
BR	2	No	Mulefat Riparian Scrub	Yes
BR	3	No	Mulefat Riparian Scrub	Yes
BR	4	No	-	Confirmed
BS	1	No	-	Confirmed
BS	2	No	Mulefat-Blue Elderberry Riparian Scrub	Yes
BS	3	No	Mulefat-Saltgrass Riparian Scrub	Yes
BS	4	No	Mulefat-Saltgrass Riparian Scrub	Yes
BS	5	Yes	-	Confirmed
BS	6	Yes	-	Confirmed
BS	7	No	Mulefat-Saltgrass Scrub	Yes
BS	8	No	-	Confirmed
BS	9	No	-	Confirmed
BT	1	No	-	Confirmed
BT	2	No	Mulefat Scrub	Yes
BT	3	No	Mulefat Scrub	Yes
BT	4	No	- Confirmed	
BT	5	No	- Confirmed	
BT	6	No	-	Confirmed
BU	1	No	-	Confirmed



Transect ⁸	Plot	Veg. Determination Based on Plot Survey Data	Vegetation Existing Onsite Prior to Fire & Human Disturbances	Atypical Situation Veg. Determination Based on Pre-Fire Vegetation
BU	2	No	-	Confirmed
BU	3	No	-	Confirmed
BU	4	No	-	Confirmed
BV	1	No	-	Confirmed
BV	2	No	-	Confirmed
BV	3	No	-	Confirmed
BV	4	No	-	Confirmed
BW	1	No	-	Confirmed
BW	2	No	-	Confirmed
BW	3	No	-	Confirmed
BW	4	No	-	Confirmed
BX	1	No	-	Confirmed
BZ	1	No	-	Confirmed
BZ	2	No	Mulefat Scrub	Yes
BZ	3	No	Mulefat Scrub	Yes
BZ	4	No	-	Confirmed
CA	1	Yes	Does not apply	Not an Atypical Situation
СВ	1	No	Does not apply	Not an Atypical Situation
СВ	2	No	Does not apply	Not an Atypical Situation
СВ	3	No	Does not apply	Not an Atypical Situation
СВ	4	No	Does not apply	Not an Atypical Situation
CC	1	No	Does not apply	Not an Atypical Situation
CC	2	No	Does not apply	Not an Atypical Situation
CC	3	No	Does not apply	Not an Atypical Situation
CC	4	No	Does not apply	Not an Atypical Situation
CD	1	No	Does not apply	Not an Atypical Situation
CD	2	No	Does not apply	Not an Atypical Situation
CD	3	No	Does not apply	Not an Atypical Situation
CD	4	No	Does not apply	Not an Atypical Situation
CD	5	No	Does not apply	Not an Atypical Situation